

governmentattic.org

"Rummaging in the government's attic"

Description of document: United States Geological Survey (USGS) Meeting Minutes

of the National Civil Applications Committee (Space

Photography), 1975-1980

Requested date: 13-February-2023

Release date: 06-June-2023

Posted date: 31-July-2023

Source of document: FOIA Request

USGS FOIA P.O. Box 66783

Albuquerque, NM 87193 Email: <u>foia@usgs.gov</u>

The governmentattic.org web site ("the site") is a First Amendment free speech web site and is noncommercial and free to the public. The site and materials made available on the site, such as this file, are for reference only. The governmentattic.org web site and its principals have made every effort to make this information as complete and as accurate as possible, however, there may be mistakes and omissions, both typographical and in content. The governmentattic.org web site and its principals shall have neither liability nor responsibility to any person or entity with respect to any loss or damage caused, or alleged to have been caused, directly or indirectly, by the information provided on the governmentattic.org web site or in this file. The public records published on the site were obtained from government agencies using proper legal channels. Each document is identified as to the source. Any concerns about the contents of the site should be directed to the agency originating the document in question. GovernmentAttic.org is not responsible for the contents of documents published on the website.



United States Department of the Interior

U. S. GEOLOGICAL SURVEY 12201 Sunrise Valley Drive Reston, Virginia 20192-0002

In Reply Refer To: U.S. Geological Survey Post Office Box 66783 Albuquerque, New Mexico 87193

June 6, 2023

Re: U.S. Geological Survey (USGS) Freedom of Information Act (FOIA) Tracking # DOI-USGS-2021-002476 – Response

This letter is our response to your FOIA request dated February 13, 2021, in which you requested the following records:

A copy of the meeting minutes for each meeting of the National Civil Applications Committee (aka Civil Applications Committee or CAC) during the years 1975 – 1980.

We are enclosing one portable document format (PDF) file containing records responsive to your request, which are being released to you in part. As we have explained in prior communications, the records were classified, and USGS does not have the authority to declassify records. We consulted with the National Reconnaissance Office (NRO) and the Central Intelligence Agency (CIA) to request review and declassification of the records, as appropriate. We reasonably foresee that disclosure would harm an interest protected by one or more of the nine exemptions to the FOIA's general rule of disclosure; therefore, portions of these materials are being withheld pursuant to the following FOIA exemptions.

Exemption 1

Material that is properly classified under Executive Order 13526 is denied pursuant to FOIA Exemption (b)(1). Section 1.4 *Classification* Categories states that "information shall not be considered for classification unless its unauthorized disclosure could reasonably be expected to cause identifiable or describable damage to the national security..." The information must also pertain to one or more of a specified list. Item (c) of that list, intelligence activities (including covert action), intelligence sources or methods, or cryptology, applies to these records, and we

are withholding 20 pages in part and one page in full under Exemption 1. The information withheld includes mission-related projects and processes. Exemption 3 also applies to these withholdings, as explained below.

Exemption 3

Exemption 3 allows the withholding of information protected by a nondisclosure provision in a federal statute other than FOIA.

The relevant withholding statute for the NRO is 10 U.S.C. § 424 – Disclosure of organizational and personnel information: exemption for specified intelligence agencies, which provides (except as required by the President or for information provided to Congress), that no provision of law shall be construed to require the disclosure of the organization or any function of the NRO; the number of persons employed by or assigned or detailed to the NRO; or the name or official title, occupational series, grade, or salary of any such person.

There are two statutes that apply for the CIA. Section 6 of the Central Intelligence Agency Act of 1949, as amended, 50 U.S.C. 46 § 3507, states that "the Director of National Intelligence shall be responsible for protecting intelligence sources and methods from unauthorized disclosure...and the provisions of any other laws which require the publication or disclosure of the organization, functions, names, official titles, salaries, or numbers of personnel employed by the Agency."

Section 102(i)(1) of the National Security Act of 1947, as amended, 50 U.S.C. 15 § 403-1, states "the Director of National Intelligence shall protect intelligence sources and methods from unauthorized disclosure."

We are withholding 36 pages in part and one page in full under Exemption 3. The material withheld includes mission related projects and processes, along with employee names and titles.

Exemption 6

Exemption 6 allows an agency to withhold "personnel and medical files and similar files the disclosure of which would constitute a clearly unwarranted invasion of personal privacy." <u>5</u> <u>U.S.C. § 552(b)(6)</u>. We are withholding 20 pages in part under Exemption 6.

The phrase "similar files" covers any agency records containing information about a particular individual that can be identified as applying to that individual. To determine whether releasing records containing information about a particular individual would constitute a clearly unwarranted invasion of personal privacy, we are required to balance the privacy interest that would be affected by disclosure against any public interest in the information.

Under the FOIA, the only relevant public interest to consider under the exemption is the extent to which the information sought would shed light on an agency's performance of its statutory duties or otherwise let citizens 'know what their government is up to.' The burden is on the requester to establish that disclosure would serve the public interest. When the privacy interest at stake and the public interest in disclosure have been determined, the two competing interests must be

weighed against one another to determine which is the greater result of disclosure: the harm to personal privacy or the benefit to the public. The purposes for which the request for information is made do not impact this balancing test, as a release of information requested under the FOIA constitutes a release to the general public.

The information that has been withheld under Exemption 6 consists of employee names, and we have determined that the individuals to whom this information pertains have a substantial privacy interest in withholding it. Additionally, we have determined that the disclosure of this information would shed little or no light on the performance of the agency's statutory duties. Because the harm to personal privacy is greater than whatever public interest may be served by disclosure, release of the information would constitute a clearly unwarranted invasion of the privacy of these individuals, and we are withholding it under Exemption 6.

Appeal Rights

You may appeal this response to the Department's FOIA/Privacy Act Appeals Officer. If you choose to appeal, the FOIA/Privacy Act Appeals Officer must receive your FOIA appeal <u>no</u> <u>later than 90 workdays</u> from the date of this final response. Appeals arriving or delivered after 5 p.m. Eastern Time, Monday through Friday, will be deemed received on the next workday.

Your appeal must be made in writing. You may submit your appeal and accompanying materials to the FOIA/Privacy Act Appeals Officer by mail, courier service, fax, or email. All communications concerning your appeal should be clearly marked with the words: "FREEDOM OF INFORMATION APPEAL." You must include an explanation of why you believe this response is in error. You must also include with your appeal copies of all correspondence between you and USGS concerning your FOIA request, including your original FOIA request and this response. Failure to include with your appeal all correspondence between you and USGS will result in the Department's rejection of your appeal, unless the FOIA/Privacy Act Appeals Officer determines (in the FOIA/Privacy Act Appeals Officer's sole discretion) that good cause exists to accept the defective appeal.

Please include your name and daytime telephone number (or the name and telephone number of an appropriate contact), email address and fax number (if available) in case the FOIA/Privacy Act Appeals Officer needs additional information or clarification of your appeal.

DOI FOIA/Privacy Act Appeals Office Contact Information

Department of the Interior
Office of the Solicitor
Attn: FOIA/Privacy Act Appeals Office
1849 C Street, N.W.
MS-6556 MIB
Washington, DC 20240

Telephone: (202) 208-5339 Fax: (202) 208-6677

Email: FOIA.Appeals@sol.doi.gov

The 2007 FOIA amendments created the Office of Government Information Services (OGIS) to offer mediation services to resolve disputes between FOIA requesters and Federal agencies as a non-exclusive alternative to litigation. Using OGIS services does not affect your right to pursue litigation. You may contact OGIS in any of the following ways:

Office of Government Information Services National Archives and Records Administration 8601 Adelphi Road - OGIS College Park, MD 20740-6001

Telephone: (202) 741-5770 Fax: (202) 741-5769 Toll-free: 1 (877) 684-6448 E-mail: ogis@nara.gov

https://www.archives.gov/ogis Web:

Please note that using OGIS services does not affect the timing of filing an appeal with the Department's FOIA and Privacy Act Appeals Officer.

Contact information for the Department's FOIA Public Liaison, who you may also seek dispute resolution services from, is available at https://www.doi.gov/foia/foiacenters.

You agreed to pay up to \$100.00 for the processing of this request; however, since we did not comply with the FOIA's statutory time limits, there is no billable fee.

This completes our response to your request. If you have any questions about our response, you may contact me by electronic mail at foia@usgs.gov or at jewilson@usgs.gov. Thank you for your interest in the U.S. Geological Survey.

Sincerely,

JANIS WILSON WILSON Date: 2023.06.06 08:23:00

Digitally signed by JANIS -06'00'

Janis Wilson U.S. Geological Survey Government Information Specialist

Enclosure:

21-2476 – CAC Minutes Redacted.pdf (138 pages)



864000-76

Declassified on Oct 14, 2022 following review by multiple agencies.

Report of Meeting

FEB 6 1976

COMMITTEE FOR CIVIL APPLICATIONS OF CLASSIFIED OVERHEAD PHOTOGRAPHY OF THE UNITED STATES

Held at the Special Mapping Center, USGS, Reston, Virginia
1300-1600 Hours, 23 January 1976

ATTENDANCE

William A. Radlinski, Chairman Associate Director, USGS

John W. Jarman, Member Civil Works Directorate, Office, Chief of Engineers, Corps of Engineers

Leonard Jaffe, Member
Deputy Associate Administrator for Applications, NASA

Wilbur H. Eskite, Alternate Member
Director, Satellite and Advanced Technology Office, NOAA

H. Matthew Bills, Alternate Member
Deputy Director for the Office of Monitoring and
Technical Support, EPA

Harold Strickland, Alternate Member
Assistant Director for Operations, Division of
Engineering, U.S. Forest Service, Department of Agriculture

Roy E. Fordham, Executive Secretary Chief, Special Mapping Center, USGS

> (b)(3) (b)(6)

Charles L. Murphy, Observer
Office of the Under Secretary of the Air Force

Joseph A. Baclawski, Observer Office of COMIREX



CONTROL SYSTEM ONLY

Sory L of LL sources.

The state of the s



den de Maria de Maria de la compositorio della comp

864000 76

Myron W. Krueger, Observer
Director Special Activities, Office of
DoD and Interagency Affairs, NASA

Clifton E. James, Observer Special Assistant, Office of Monitoring and Support, EPA

Robert F. Holmes, Observer
Deputy Chief, Environmental Interpretation Center, EPA

CONTROL SIVETEM CALLY

HEARSHAR TO TELENTE COME 11002

THEORIE OF ETCOTHE CIDEN 11002

THEORIE OF ETCOTHE CIDEN 11002



864000 76

Opening Remarks

Chairman Radlinski opened the first meeting of the Committee for Civil Applications of Classified Overhead Photography of the United States by giving the sequence of events which led to the setting up of the USGS classified facility at Reston, and the recent actions that led to the establishment of the Committee.

As an additional agenda item Mr. Radlinski proposed that the Committee review and comment on the report of "Civil Uses of Satellite Sensor Data" for a background paper for the Space Policy Committee Working Group, State Department. Although Mr. Jaffe had some reservations whether the Committee was chartered for this purpose it was agreed that it would be appropriate to discuss this subject later in the meeting.

He also got agreement from the Committee to add a Defense
Mapping Agency observer to the Committee. Any other later proposals
for observers will be considered as they are received.

It was agreed that the existence and name of the Committee are not classified but reports and other documents produced by the Committee will be classified as required. The Committee will operate at the lowest possible classification level and use "annexes" whenever possible to handle selected material of higher classification. Action is underway to obtain operational clearances for all Committee members and their alternates.

HANDLE VIA





<u> 864000 76</u>

partition of the state of the s

All members are to send the Chairman a list of names of individuals from their respective agencies needing operational clearances. These will be forwarded to office for action.

(b)(3)

2. Guidelines

Draft operational guidelines were provided each participant prior to the meeting. Such guidelines were required in the October 3, 1975, memorandum which called for establishment of the Committee. Prior to discussion of the proposed guidelines Mr. Fordham briefed the Committee on the present system for submitting requirements to DCI; described the kinds of materials available at SMC; showed graphically the extent of the usable coverage (90 percent cloud free) through the last mission; showed graphically the latest requirements submitted to DCI; described the flow of civil agency requirements; and described criteria used for mission evaluation. He pointed out that all current user agencies had input to the latest requirements, except NASA.

The Committee agreed that the present system for submitting requirements to DCI continue as is, and that a working group be formed with a member from each user agency (USGS, FS, SCS, NOAA, EPA, and CE) to assemble the user agency requirements, and evaluate, consolidate, standardize, and establish priorities for the aggregate. One of the working group's initial tasks will be to establish broad

MANGELL WIA

DECLASSIFIED

18 4 igom fråg derfyn ottlessylskien ATTOTAL OF ELEMENTS OF THE THORS en character de contracteur

CONTROL SYSTEM CHLY

AND THE PERSON NAMED IN

763 - <u>864000 76</u>

3

Fich amendad

guidelines for its operation. The working group will submit their findings to the Committee for approval before requirements are submitted to the DCI.

2,4,5

The Intelligence field will in no way become involved in determining requirements and setting priorities for the civil community except in a purely operational sense.

(b)(3) (b)(6)

briefed the Committee on the present status of

downgrading of materials. A civil agency annex is being drafted on downgrading materials to the SECRET level and possibly to an unclassified level. The above will most likely require rectification

and degradation of the image. Presently there is no action to

did emphasize that none of

the above can be accomplished at the present time. He stated that individual cases of downgrading to SECRET will continue to be

handled by Inlow's office in an ad hoc manner.

downgrade the film itself.

The Committee agreed that, to facilitate civilian agencies' use of classified systems, other Federal agencies should be encouraged to use the E-1 facility and that technical briefings be given periodically. Concerning State and local agencies, the Committee agreed that only Federal agencies would be included at this time. Classified materials accessibility by commercial firms under contract to a Federal agency will be handled by the agency concerned.

DECLASSIFIED

HANDLE VIA

CONTROL STATEM COME

A WANT WARREN DAY

(b)(3) (b)(6)



864000 76

到着在前的政治指面的制度的对比较低处的提供不少等的中心的表示。 中心 医甲基甲基二十二

4

ex Feb 20 minute

The Committee questioned whether it should inform <u>all</u> Federal civil agencies of the availability and use of classified materials. Although most believed that it should, the problem of limited facilities and manpower could be prohibitive. Mr. Radlinski recommended that this question be discussed further at the next meeting, and asked that each member come prepared with a list of agencies that they believe could benefit from such knowledge.

Concerning the Committee's geographic area of interest it was agreed that the State Department's definitions would be used.

Accordingly the Committee's concern will be for the United States and outlying areas, including its territories and possessions.

Foreign requirements, including Antarctica, will be submitted directly to DCI by the requesting agency.

The USGS E-1 facility can be set up for training courses, but some reimbursement may be needed. Also, available physical space could become a problem depending on the size of the training program.

1

The Committee is charged with seeing that classified overhead photography is not used in direct support of law enforcement activities. Mr. Jaffe questioned why law enforcement was being excluded. Further, he questioned the difference between law





ST TENS

STEERS FROM BENEFAL DEPRACES OF THE STEERS OF CARROLL OF



864000 76

see the meter remarks

enforcement and regulatory activities. The discussion that followed did not bring forth an acceptable answer to his question. The Committee may have to refer questions of uses of classified materials for law enforcement and regulation to the proper legal authorities for clarification.

The guidelines, which reflect the changes given above, are attached to these minutes. They will be considered by the Committee for approval at its next meeting.

3. Input to study of satellite systems

Mr. Jaffe stated he did not believe that the Committee should comment on the unclassified portion of the background paper study on the Civil Uses of Satellite Sensor Data and this was the consensus of the Committee. It was agreed however that Committee members should review the classified portion of the report and send any comments to Mr. Radlinski. Each agency is free to review the unclassified portion of the report as it sees fit. However, a response to the Committee on the unclassified portion is not required.

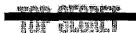
4. Reports of the Committee

Mr. Radlinski stated that the Committee would report to the Secretary of the Interior on the results of the first meeting, and annually thereafter.

CONTIDECLASSIFIED



ST TREAT CONTRACTOR CO



Milliancian trip bentrom strategy and and program

78 - <u>864001</u> 76

Next Meeting

The next scheduled meeting of the Committee will be held on February 20, 1976, beginning at 9:30 a.m., in U.S. Geological Survey Building E-1, Isaac Newton Square, Reston, Virginia. An advance copy of the agenda will be provided to each member.

Enclosure

HAMILE YIA COMTROL

781-1 RECEPT FROM SERENH PEULATURITHAN RECEPT FROM SERENH PEULATURITHAN RECEPTUR SERENH ES CON PEULATURITHAN RECEPTUR SERENH PEULATURITHAN RECEPTURITHAN PEULATURITHAN RECEPTURITHAN PEULATURITHAN RECEPTURITHAN PEULATURITHAN RECEPTURITHAN PEULATURITHAN PEULATURITHAN PEULATURITHAN RECEPTURITHAN PEULATURITHAN PEULATURI

Top opener

Report of Meeting

864024-76

COMMITTEE FOR CIVIL APPLICATIONS OF CLASSIFIED OVERHEAD PHOTOGRAPHY OF THE UNITED STATES

Held at the Special Mapping Center, USGS, Reston, Virginia 0930-1210 Hours, 20 February 1976

000%

ATTENDANCE

Members, Alternates, and Observers

William A. Radlinski, Chairman

Roy E. Fordham, Executive Secretary

Leonard Jaffe, NASA

Albert C. Trakowski, EPA

Kenneth I. Daugherty, DMA

Harold Strickland, USDA

Declassified on Oct 14, 2022 following review by multiple agencies.

(b)(3)

(b)(6)

Others

Frederick Doyle, USGS

Clifton E. James, EPA

Robert F. Holmes, EPA

Ray P. Allison, USDA

Jim Morrison, NASA

DECLASSIFIED

Myron W. Krueger, NASA

Merle E. Southern, USGS

Absent

Department of Commerce representative

TKU-1
EXEMPT FROM GENERAL GEGLASSIFICATION
CHERIDLE OF EXERCISE CRISS 11652
EXEMPTION CATEGORY ED (2)
AUTOMATICALLY DEGLASSIFIED ON
UPOSSIBLE TO EXTERNIBE

Page 1 of 9 pages.

eni arauri

Topy I of 10 copies.

HANDLE VIA

CONTROL SYSTEM /TAN



1. Opening Remarks

The Chairman opened the second meeting of the Committee for Civil Applications of Classified Overhead Photography of the United States by requesting the use of the lowest possible classification level on Committee records. Since the Departments of Agriculture and Commerce and EPA do not have facilities for holding TOP SECRET-TK documents, Committee members and their alternates must come to Building E-1 to review pertinent materials. The Committee will make every effort to keep meeting notices, agenda, etc., unclassified.

- Approval of Agenda
 The proposed agenda was approved as presented.
- 3. Approval of Report of Meeting on January 23, 1976
 The Report of Meeting on January 23 was amended and the approved revised version is attached to this report.
- 4. Operational Guidelines for the Civil Applications Committee

 The operational guidelines were approved with the following changes:
 - Para. III B. Geographical Area of Interest

The Committee will restrict its activities to the United States, its territories and possessions, and outlying areas where U.S. civil Federal agencies are authorized to operate.

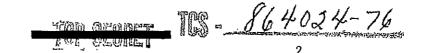
BY TRN-1
EXEMPT FROM GENERAL DECLASSIFICATION
SCHEDURE OF EXEMPTION CRICAD 11852
EXEMPTION CATEGORY SO (2)
AUTOMATICALLY DECLASSIFIED ON
MYPOSSIBLE TO DETERMINE

Page 2 of 2 pages.

Copy of 10 copies.

Tan oconer

CONTROL SYSTEM ONLY



Para. III E. Civil Uses of TALENT-KEYHOLE Information and Materials

The Committee will insure that the requirements and proposed uses for TALENT-KEYHOLE information and imagery by civil members will be in accordance with national policies and applicable laws.

In addition, it was recommended that a paragraph should be added to the guidelines to state that the Committee will not oversee CIA or DoD activities in the United States. The wording of this paragraph will be coordinated with COMIREX and will be discussed at the next meeting.

5. Responsibility of Committee to potential non-member civil agency users.

It was agreed that it is the responsibility of the Committee to insure that Federal civil agencies are made aware of the availability and use of TALENT-KEYHOLE materials. In order to accomplish this responsibility, the Committee will arrange for a technical briefing that can be presented at the SECRET level. A listing of potential Departmental and Independent Agency users will be prepared and a letter from Secretary Kleppe will be drafted inviting agency representatives to the briefing. The consensus was that the briefing should be limited to about two hours and be held in a facility located in downtown Washington, D.C. The tentative time and place for holding the subject briefing would be this July or August in the auditorium at NASA Headquarters. The Executive Secretary will draft a proposal for the briefing.

EY TRU-1
EXEMPT FROM GENERAL DECLASSIFICATIL
SCHEDULE OF EXECUTIVE ORDER 11062
EXEMPTION CATEGORY ED (2)
AUTOMATICALLY DECLASSIFIED OR
IMPOSSIBLE TO CETEPTURE

Ease 3, of 1 pages.

Tab Clare

Form Z of 10 copies.

HANDLE VIA



There was a brief discussion on the training of potential users. The Committee agreed that no formal training program would be established at this time. However, training would be provided to agencies as individual agency requirements were established.

6. Guidelines for Working Group for User Requirements

The Committee was briefed by Mr. Fordham on the first meeting of the Working Group that was held on February 18, 1976, in Building E-1. At this meeting preliminary operational guidelines were developed for governing the actions of the Working Group.

In general, the Working Group is responsible for providing support to the Committee in connection with the submission of civil requirements for classified photography to the Director of Central Intelligence (DCI). The basic functions of the Working Group will be to receive, evaluate, consolidate, and establish priorities for civil requirements and submit recommendations to the Committee for approval.

A draft of the operational guidelines for the Civil Applications
Committee Working Group will be presented to the Committee at the next
meeting. It was requested that each user agency identify their official
representative by memorandum as a matter of record.

7. Use of materials for law enforcement and regulation


DECLASSIFIED

It was agreed that the Committee has the responsibility to insure the proper use of the classified system within the Federal civil community. Concern was expressed, however, on how the Committee could carry out

Page I of I page.

Page 12 of 2 pages. Sour 7 of 10eoptes.

HANDLE VIA



113 - 864024-76

these responsibilities. In the case of regulatory functions, the general feeling is that classified material would only be used for gathering surveillance information. This information would not be used in court but would require the gathering of forensic data by other collection systems. Although there was agreement that the user agency has the ultimate responsibility for the proper use of classified data, the Committee does have responsibility to insure that proposed uses, to be identified by the user agency when requesting data, are proper and in accord with laws and regulations.

The Committee agreed that draft guidelines should be prepared in connection with the proper use of the classified materials by civil agencies.

8. Background Paper on Civil Use of Satellite Sensor Data

The Department of Agriculture representative submitted detailed comments on subject background paper. These were subsequently forwarded to Leon Sloss, Department of State for his consideration and use. Fred Doyle briefed the Committee on the Space Policy Committee meeting held January 23, 1976, at the Department of State.

9. Next Meeting

The next meeting of the Committee will be held on March 23, 1976, beginning at 9:30 a.m., in U.S. Geological Survey Building E-1, Isaac Newton Square, Reston, Virginia.

Y THM-I
EXEMPT FROM CEREGAL EXCLASSIFICATION
SCHEDULE OF EXEMPTION CATEGORY ES (2)
AUTOMATICALLY ESPANSIFIED ON
IMPOSSIBLE TO TEXEMILY

the feether of the fe

Copy La of Le copies.

Tin Croot

HANDLE VIA

TOR OF ART

TB - 864024-76

Amended pages 3, 4, and 5 to Civil Applications Committee

Report of Meeting - January 23, 1976

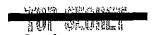
AY TRA-1
EXEMPY FROM GERENAL DESLACATION SCHEDULE OF EXECUTIVE CINES 11008
EXEMPTION CAJEGORY E3 (8)
AUTOMATICALLY DESLACATIVE 80
IMPOSSIBLE TO DEFERANCE

Page of 2 pages.

TAD CEODET

Copy Z. of 10 copies.

HANDLE VIA



TB - 864024-76

guidelines for its operation. The Working Group will submit their findings to the Committee for approval before requirements are submitted to the DCI.

Intelligence organizations will in no way become involved in

determining requirements and setting priorities for the civil community. (b)(3) (b)(6) briefed the Committee on the present status of downgrading of classified materials. A civil agency annex has been drafted on downgrading some materials to the SECRET level. possibility of downgrading materials on U.S. areas exists, but it will require the protection of the highest quality imagery from the currently operational systems. Presently there is no authority (b)(3) for civil agencies to downgrade the film itself. (b)(6)that while none of the above is authorized at the present time, individual cases of downgrading to SECRET can be referred on an

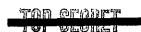
The Committee agreed that, to facilitate civilian agencies' use of classified systems, other Federal agencies should be encouraged to use the E-1 facility and that technical briefings be given periodically. Concerning State and local agencies, the Committee agreed that only Federal agencies would be included at this time. Classified materials accessibility by commercial firms under contract to a Federal agency will be handled by the agency concerned.

TENULE OF EXECUTIVE DRIVEN 11962

ad hoc basis to his office.

HANDLE VIA CONTROL SYSTEM ONLY

For Y of 10 coples.



TB = _ 864024-76

The Committee questioned whether it should inform all Federal civil agencies of the availability and use of classified materials. Although most believed that it should, the problem of limited facilities and manpower could be prohibitive. Mr. Radlinski recommended that this question be discussed further at the next meeting, and asked that each member come prepared with a list of agencies that they believe could benefit from such knowledge.

Concerning the Committee's geographic area of interest it was agreed that the State Department's definitions would be used.

Accordingly the Committee's concern will be for the United States and outlying areas, including its territories and possessions.

Foreign requirements, including Antarctica, will be submitted directly to DCI by the requesting agency.

The USGS E-1 facility can be set up for training courses, but some reimbursement may be needed. Also, available physical space could become a problem depending on the size of the training program.


The Committee is charged with seeing that classified overhead photography is not used improperly by civil agencies. There was considerable discussion on the definition of "proper use" and whether law enforcement and regulatory activities were improper. The discussion did not bring forth an acceptable answer to this question. The Committee may have to refer questions of uses of classified materials for law enforcement and regulation to the proper legal authorities

for clarification.

Fesso L of L pages.

Copy I of Dooples.

TAN OFART July Work CONTROL SYSTEM ONE





864024-76

5

The guidelines, which reflect the changes given above, are attached to these minutes. They will be considered by the Committee for approval at its next meeting.

3. Input to study of satellite systems

Mr. Jaffe stated he did not believe that the Committee should comment on the unclassified portion of the background paper study on the Civil Uses of Satellite Sensor Data and this was the consensus of the Committee. It was agreed however that Committee members should review the report and send any comments to Mr. Radlinski. The Committee will not take an official position on the unclassified systems as described in the report.

4. Reports of the Committee

Mr. Radlinski stated that the Committee would report to the Secretary of the Interior on the results of the first meeting, and annually thereafter.

5. Next Meeting

The next meeting of the Committee will be held on February 20, 1976, beginning at 9:30 a.m., in U.S. Geological Survey Building E-1, Isaac Newton Square, Reston, Virginia. An advance copy of the agenda will be provided to each member.

Enclosure



Copy 1/ of /0 copies.

SANDLE VIA

March 29, 1976

Declassified on Oct 14, 2022 following review by multiple agencies.

Report of Meeting

Civil Applications Committee

Held at the Special Mapping Center, USGS, Reston, Virginia

0930-1200 Hours, March 23, 1976

Tes 844181-77

ATTENDANCE

Members, Alternates and Observers

William A. Radlinski, Chairman

Roy E. Fordham, Executive Secretary

Harold Strickland, USDA

John W. Jarman, Army

Wilbur H. Eskite, Commerce

Albert C. Trakowski, EPA

James R. Morrison, NASA

(b)(6)

John J. Schadegg, ICRS

(b)(6)

Others

Clifton E. James, EPA

Myron W. Krueger, NASA

Merle E. Southern, USGS

Pego L of 5

Ton erass

HANDLE VIA

CONTROL SYSTEM ONLY

11052



COTY 1 of 10 copies.

Approval of Agenda

The proposed agenda was approved with the addition of an item concerning a DMA classified briefing.

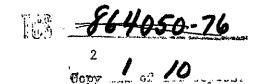
- Approval of Report of Meeting on February 20, 1976 The Report of Meeting on February 20 was amended (see attached pages) and approved with the following changes:
 - Item 7, paragraph one, first sentence. sentence was changed to delete the words "to insure" and replace them with the phrase "with respect to."
 - Item 7, paragraph two. The following sentence was added "The Chairman will arrange for the drafting of such guidelines."
- Operational Guidelines for the Civil Applications Committee The operational guidelines were approved with the following changes:

Para. III B. Geographical Area of Interest The Committee will restrict its activities to the United States, its territories and possessions, and outlying oceanic areas where U.S. civil Federal agencies are authorized to operate. Foreign areas are specifically

excluded.

CONTROL SYSTEM ON





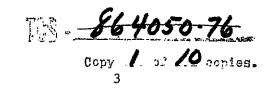
Para. III C. Civil/Intelligence Interface for Requirements Civilian requirements for TALENT-KEYHOLE imagery will be approved, prioritized, and transmitted to the DCI by the Committee for all civilian organizations (members and non-members of the Committee). The DCI will not take part in any way in judgments concerning civil agency needs or priorities, nor will the Committee have any concern whatsoever with respect to DCI or Department of Defense (DoD) programs or uses of classified overhead photography.

- Para. III E. Civil Uses of TALENT-KEYHOLE Information and Materials The Committee will insure that the requests and proposed uses for TALENT-KEYHOLE information and imagery by civil members will be in accordance with national policies and applicable laws.
- 4. Guidelines for Proper Use of Data The Chairman deferred the discussion of this item until the next meeting.
- 5. Status Report from Working Group
 - A memorandum, subject, Operational Guidelines for the Civil Applications Committee Working Group, dated March 19, 1976, is attached to this report. These guidelines will be reviewed

-and approved at the next meeting.

HANDLE VIA CONTROL SYSTEM ONLY





- Mission 1211. The results of Mission 1211-1, 2, and 3 were presented to the Committee. Approximately 152,000 nautical square miles of acceptable coverage was collected in civil requirement areas.
- Mission 4346. Forty-seven target areas have been submitted for acquisition of imagery on Mission 4346. This represents the first submission of requirements for the KH-8 system by the Civil Applications Committee.
- Mission 1212. The user agencies will submit requirements for Mission 1212 to the Working Group by March 24, 1976. The composited civil requirements will be reviewed by the CAC on April 12, 1976.
- User Agency Briefing. The proposed "User Agency Briefing"

 was discussed at the Working Group meeting on March 18, 1976.

 Subjects and demonstration materials were solicited from the various agencies. An outline for the proposed briefing will be presented to the Committee following a meeting with COMIREX to determine the level of content that can be included in the briefing at the Secret level.
- 6. Request from AID for "observer" status

 The Committee reviewed a request from the Agency for International


 Development, Department of State, to have an observer assigned

.....to the Committee. The decision of the Committee was to deny
HANDLE VIA

inn praept

CONTROL SYSTEM ONL





(b)(6)

the request.

It was decided that technical assistance and coordination could be accomplished with AID on an agency by agency basis instead of through Committee participation. In addition, the presence of an official observer from AID on the Committee might present the appearance to outsiders that the Committee was involved in foreign activities (see attached letter of response to AID).

7.	Operational	Systems	Briefing

presented a briefing in connection with the organization, functions, and programs of the National Reconnaissance Office (NRO) and the Intelligence Collection and Requirements Staff (ICRS).

8. Next Meeting

The next meeting of the Committee will be April 12 at 0930 hours at the Special Mapping Center.

Enclosures 3

TKP-E SMEMPT FROM COMERNAL BETTARDIFICATION COMBRUTE OF EMPTORIA CO CR 11852 EXEMPTION CATCOORY ED (2) BUTGHATIGHTLY BECLASSIFIED ON CATCOORY TO CATCOORY TO

Pere 5 5

HANDLE VIA CONTROL SYSTEM ONLY

Declassified on Oct 14, 2022 following review by multiple agencies.

Report of Meeting 1 = 864024-76

COMMITTEE FOR CIVIL APPLICATIONS OF CLASSIFIED OVERHEAD PHOTOGRAPHY OF THE UNITED STATES

Held at the Special Mapping Center, USGS, Reston, Virginia 0930-1210 Hours, 20 February 1976

ATTENDANCE

Members, Alternates, and Observers

William A. Radlinski, Chairman

Roy E. Fordham, Executive Secretary

Leonard Jaffe, NASA

Albert C. Trakowski, EPA

Harold Strickland, USDA

(b)(3)

(b)(6)

Kenneth I. Daugherty, DMA

Others

Frederick Doyle, USGS

Clifton E. James, EPA

Robert F. Holmes, EPA

Ray P. Allison, USDA

Jim Morrison, NASA

Myron W. Krueger, NASA

Merle E. Southern, USGS

Absent

Department of Commerce representative

KKS.5 TATALOR CONTROL OF THE STREET THOOSIDEC TO COMMUNIC

Pers L of L pages.

Copy In of L copies.

HANDLE VIA

CONTROL SYSTEM COM



TIS - S64034-76

1. Opening Remarks

The Chairman opened the second meeting of the Committee for Civil Applications of Classified Overhead Photography of the United States by requesting the use of the lowest possible classification level on Committee records. Since the Departments of Agriculture and Commerce and EPA do not have facilities for holding TOP SECRET-TK documents, Committee members and their alternates must come to Building E-1 to review pertinent materials. The Committee will make every effort to keep meeting notices, agenda, etc., unclassified.

- Approval of Agenda
 The proposed agenda was approved as presented.
- 3. Approval of Report of Meeting on January 23, 1976
 The Report of Meeting on January 23 was amended and the approved revised version is attached to this report.
- 4. Operational Guidelines for the Civil Applications Committee

 The operational guidelines were approved with the following changes:

Para. III B. Geographical Area of Interest

The Committee will restrict its activities to the United States, its territories and possessions, and outlying areas where U.S. civil Federal agencies are authorized to operate.

ty Tabla
exempt each collection of the exempt each collection of the exempt collection of the exempt call of

Fase 2 10 2 pages.

Copy of 10 copies.

ETTE STATE OF THE STATE OF

HANDLE VIA



Para. III E. Civil Uses of TALENT-KEYHOLE Information and Materials

The Committee will insure that the requirements and proposed uses for TALENT-KEYHOLE information and imagery by civil members will be in accordance with national policies and applicable laws.

en endendi katilianendi ililikalianen kulimainanta kundin kulinin hilaidi in perkeren a en kandikung kara eksa

In addition, it was recommended that a paragraph should be added to the guidelines to state that the Committee will not oversee CIA or DoD activities in the United States. The wording of this paragraph will be coordinated with COMIREX and will be discussed at the next meeting.

5. Responsibility of Committee to potential non-member civil agency users.

It was agreed that it is the responsibility of the Committee to insure that Federal civil agencies are made aware of the availability and use of TALENT-KEYHOLE materials. In order to accomplish this responsibility, the Committee will arrange for a technical briefing that can be presented at the SECRET level. A listing of potential Departmental and Independent Agency users will be prepared and a letter from Secretary Kleppe will be drafted inviting agency representatives to the briefing. The consensus was that the briefing should be limited to about two hours and be held in a facility located in downtown Washington, D.C. The tentative time and place for holding the subject briefing would be this July or August in the auditorium at NASA Headquarters. The Executive Secretary will draft a proposal for the briefing.

CY TRU-1
EXEMPT FROM COMERAN DECLARSIFICATION
COMERQUE OF EXECUTIVE OFFER A 1882
EXCLEPTION CATEGORY ED (P)
AUTOMATICALLY DECLARATION ON
MATERIALISM PROPERTY OF THE

ree 3 es 1 pases.

Control System one

Com Z of 10 coales.



3

There was a brief discussion on the training of potential users. The Committee agreed that no formal training program would be established at this time. However, training would be provided to agencies as individual agency requirements were established.

6. Guidelines for Working Group for User Requirements

The Committee was briefed by Mr. Fordham on the first meeting of the Working Group that was held on February 18, 1976, in Building E-1. At this meeting preliminary operational guidelines were developed for governing the actions of the Working Group.

In general, the Working Group is responsible for providing support to the Committee in connection with the submission of civil requirements for classified photography to the Director of Central Intelligence (DCI). The basic functions of the Working Group will be to receive, evaluate, consolidate, and establish priorities for civil requirements and submit recommendations to the Committee for approval.

A draft of the operational guidelines for the Civil Applications

Committee Working Group will be presented to the Committee at the next

meeting. It was requested that each user agency identify their official

representative by memorandum as a matter of record.

7. Use of materials for law enforcement and regulation

It was agreed that the Committee has the responsibility to insure the proper use of the classified system within the Federal civil community. Concern was expressed, however, on how the Committee could carry out

THE THE THE THE STATE OF THE CANADA THE CANADA CONTRACTOR OF CANADA CONTRACTOR CONTRACTO

Application of the property of

THE I I DE PAROE OFF I AS LONGINES

HANDLE VIA
CONTROL SYSTEM ONLY



....... soci le filition hans that the property and a property of the property of the second section of the last of the least of the le



these responsibilities. In the case of regulatory functions, the general feeling is that classified material would only be used for gathering surveillance information. This information would not be used in court but would require the gathering of forensic data by other collection systems. Although there was agreement that the user agency has the ultimate responsibility for the proper use of classified data, the Committee does have responsibility to insure that proposed uses, to be identified by the user agency when requesting data, are proper and in accord with laws and regulations.

The Committee agreed that draft guidelines should be prepared in connection with the proper use of the classified materials by civil agencies.

8. Background Paper on Civil Use of Satellite Sensor Data

The Department of Agriculture representative submitted detailed comments on subject background paper. These were subsequently forwarded to Leon Sloss, Department of State for his consideration and use.

Fred Doyle briefed the Committee on the Space Policy Committee meeting held January 23, 1976, at the Department of State.

9. Next Meeting

The next meeting of the Committee will be held on March 23, 1976, beginning at 9:30 a.m., in U.S. Geological Survey Building E-1, Isaac Newton Square, Reston, Virginia.

CARRET FESS CONCOL DEPLACEMENT OF THE CONCOLOR OF PROPERTY CONCOLOR FOR THE CONCOLOR OF THE CO

Programme and programme

tory I of 12 copies.

Enclosure

This ceres is the

CONTROL SYSTEM ONE

C06888414

DECLASSIFIED

TES - 264024-76

Amended pages 3, 4, and 5 to Civil Applications Committee Report of Meeting - January 23, 1976



Mopy Lime of the nopton.

HANDLE VIA CONTROL SYSTEM ONLY



3

entral production of the control of

guidelines for its operation. The Working Group will submit their findings to the Committee for approval before requirements are submitted to the DCI.

Intelligence organizations will in no way become involved in determining requirements and setting priorities for the civil community.

priefed the Committee on the present status of down- (b)(3) (b)(6) grading of classified materials. A civil agency annex has been drafted on downgrading some materials to the SECRET level. The possibility of downgrading materials on U.S. areas exists, but it will require the protection of the highest quality imagery from the currently operational systems. Presently there is no authority for civil agencies to downgrade the film itself. (b)(3) (b)(6) that while none of the above is authorized at the present time, individual cases of downgrading to SECRET can be referred on an ad hoc basis to his office.

The Committee agreed that, to facilitate civilian agencies' use of classified systems, other Federal agencies should be encouraged to use the E-l facility and that technical briefings be given periodically. Concerning State and local agencies, the Committee agreed that only Federal agencies would be included at this time. Classified materials accessibility by commercial firms under contract to a Federal agency will be handled by the agency concerned.

THE THE CENTER OF LACE THE CALL TO CALL THE CALL

Tan examer

Body Z of LC copies.

CONTROL SYSTEM CML*

C06888414

DECLASSIFIED



TO - 864624-76

The Committee questioned whether it should inform <u>all</u> Federal civil agencies of the availability and use of classified materials. Although most believed that it should, the problem of limited facilities and manpower could be prohibitive. Mr. Radlinski recommended that this question be discussed further at the next meeting, and asked that each member come prepared with a list of agencies that they believe could benefit from such knowledge.

Concerning the Committee's geographic area of interest it was agreed that the State Department's definitions would be used.

Accordingly the Committee's concern will be for the United States and outlying areas, including its territories and possessions.

Foreign requirements, including Antarctica, will be submitted directly to DCI by the requesting agency.

The USGS E-1 facility can be set up for training courses, but some reimbursement may be needed. Also, available physical space could become a problem depending on the size of the training program.

The Committee is charged with seeing that classified overhead photography is not used improperly by civil agencies. There was considerable discussion on the definition of "proper use" and whether law enforcement and regulatory activities were improper. The discussion did not bring forth an acceptable answer to this question. The Committee may have to refer questions of uses of classified materials for law enforcement and regulation to the proper legal authorities

for clarification.

Bassa man of Man passas.

flows I of 10 copies.

SY TEMA
CREMET FROM ECHELAL PERLAMBITETION
DEMENDING OF EXCOUNTS CROSS VERBS
EXEMPTION CALLINEY EX CO
ANTONOMINATION OF THE PROPERTY OF THE PR



Commol Basem Out:



The guidelines, which reflect the changes given above, are attached to these minutes. They will be considered by the Committee for approval at its next meeting.

3. Input to study of satellite systems

Mr. Jaffe stated he did not believe that the Committee should comment on the unclassified portion of the background paper study on the Civil Uses of Satellite Sensor Data and this was the consensus of the Committee. It was agreed however that Committee members should review the report and send any comments to Mr. Radlinski. The Committee will not take an official position on the unclassified systems as described in the report.

4. Reports of the Committee

Mr. Radlinski stated that the Committee would report to the Secretary of the Interior on the results of the first meeting, and annually thereafter.

5. Next Meeting

The next meeting of the Committee will be held on February 20, 1976, beginning at 9:30 a.m., in U.S. Geological Survey Building E-1, Isaac Newton Square, Reston, Virginia. An advance copy of the agenda will be provided to each member.

Enclosure

TRUE TO CONCENT OF THE STATE OF

The water

Copy 12 of 10 copies.

SAMPLE VIA

CONTROL DYSTEM ONL'S

UNCLASSIFIED




Amended pages 3 and 4 to Civil Applications Committee

Report of Meeting - February 20, 1976

UNCLASSIFIED

Amended page to TCS 864024-76

DECLASSIFIED



multiple agencies.

There was a brief discussion on the training of potential users. The Committee agreed that no formal training program would be established at this time. However, training would be provided to agencies as individual agency requirements were established.

Declassified on Oct 14, 2022 following review by

6. Guidelines for Working Group for User Requirements

The Committee was briefed by Mr. Fordham on the first meeting of the Working Group that was held on February 18, 1976, in Building E-1. At this meeting preliminary operational guidelines were developed for governing the actions of the Working Group.

In general, the Working Group is responsible for providing support to the Committee in connection with the submission of civil requirements for classified photography to the Director of Central Intelligence (DCI). The basic functions of the Working Group will be to receive, evaluate, consolidate, and establish priorities for civil requirements and submit recommendations to the Committee for approval.

A draft of the operational guidelines for the Civil Applications

Committee Working Group will be presented to the Committee at the next

meeting. It was requested that each user agency identify their official
representative by memorandum as a matter of record.


7. Use of materials for law enforcement and regulation

It was agreed that the Committee has responsibilities with

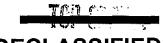
respect to the proper use of the classified system within the Federal

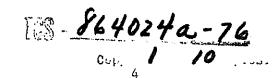


The state of the s



Amended page to TCS 864024-76





DECLASSIFIED

civil community. Concern was expressed, however, on how the Committee could carry out these responsibilities. In the case of regulatory functions, the general feeling is that classified material would only be used for gathering surveillance information. This information would not be used in court but would require the gathering of forensic data by other collection systems. Although there was agreement that the user agency has the ultimate responsibility for the proper use of classified data, the Committee does have responsibility to insure that proposed uses, to be identified by the user agency when requesting data, are proper and in accord with laws and regulations.

The Committee agreed that draft guidelines should be prepared in connection with the proper use of the classified materials by civil agencies. The Chairman will arrange for the drafting of such guidelines.

8. Background Paper on Civil Use of Satellite Sensor Data

The Department of Agriculture representative submitted detailed

comments on subject background paper. These were subsequently forwarded
to Leon Sloss, Department of State for his consideration and use.

Fred Doyle briefed the Committee on the Space Policy Committee meeting
held January 23, 1976, at the Department of State.

9. Next Meeting

The next meeting of the Committee will be held on March 23, 1976, beginning at 9:30 a.m., in U.S. Geological Survey Building E-1, Isaac Newton Square, Reston, Virginia.



9.8 C

Pag. 5

Declassified on Oct 14, 2022 following review by multiple agencies.

Report of Meeting

Civil Applications Committee

13 864011-74

Held at the Special Mapping Center, USGS, Reston, Virginia 0930-1200 Hours, April 12, 1976

ATTENDANCE

Members, Alternates and Observers

William A. Radlinski, Chairman

Roy E. Fordham, Executive Secretary

F. Phil Weber, Agriculture

John W. Jarman, Army

John W. Townsend, Commerce

Albert C. Trakowski, EPA

James R. Morrison, NASA

Joseph A. Baclawski, COMIREX

Charles Murphy, NRO

Others

Wilbur H. Eskite, Commerce

Robert Holmes, EPA

Clifton E. James, EPA

Merle E. Southern, USGS

PAR AFRAINS

TB - 864081 X - 76

1. Approval of Agenda

The proposed agenda was approved with the addition of a discussion item on the new security control manual.

- Approval of Report of Meeting on March 23, 1976
 The Report of Meeting on March 23 was approved as written.
- 3. Review of the Requirements for Mission 1212

 The requirements for panoramic and mapping camera imagery for Mission 1212 were reviewed and approved by the Committee as submitted by the Working Group. Justifications for the intended use of the imagery by each user-agency will be furnished to the Committee in writing by June 4 (see enclosure 1).
- 4. Status of Mission 1211


An ephemeris plot of the operations taken in M 1211-4 were reviewed by the Committee. Most of these operations were taken in the United States against requirements that had not been requested by the members of the Committee. Coverage of the as specifically noted since almost the entire border area was covered but the requirement is not known to the civil agencies represented on the Committee. COMIREX will be asked to inform the Committee of all requests for United States coverage of TALENT-KEYHOLE imagery (except requests by DOD/Intelligence organizations and system engineering operations) that are not handled through the Committee.

 For explanation, see Agenda Item 10 of the Report of Meeting #5, June 4, 1976

75, June 4, 1976

Copy it of All soulow.





Basa Z of L Boston.

(b)(1)

(b)(3)



5. Review of the Operational Guidelines for the Working Group

The Committee reviewed the guidelines for the Working Group

and recommended the modifications and additions stated below.

A second draft of the guidelines will be prepared and forwarded

to the Committee for approval at the next meeting (see enclosure 2).

Modifications and Additions to the Guidelines

- Para II A. Submission of Requirements by the User Agency
 A justification to support the intended use
 of the acquired imagery. In addition, a
 statement will be submitted to confirm the
 requesting agency's intent to utilize the
 collected materials properly.
- Para II B. Consolidation of User Agencies Requirements

 Compile and recommend a prioritized imagery

 requirements data file for each TALENT-KEYHOLE


 mission. The data file along with the justifications that are submitted by the requesting


 agencies will be forwarded to the Civil

 Applications Committee for review and approval.

Submission of Late Requirements

A section will be added to the guidelines to provide for the submission of requirements by user agencies subsequent to the approval of the mission plan by the Committee. The









use of these procedures will be limited to unusual situations that arise subsequent to the preparation of the standard mission plan. The section is as follows:

C. Submission of Late Requirements

In unusual situations, civil agencies may submit domestic requirements for imagery subsequent to the approval of the mission plan by the Civil Applications Committee. These requirements will be processed in the following manner:

- The requesting agency will submit the requirements to the Executive Secretary of the Civil
 Applications Committee. The request will
 include all of the appropriate information that
 would be included in a standard submission as
 outlined in II A above.
- The Executive Secretary may approve and forward the requirements to the Chairman, Imagery Collection and Requirements Staff (ICRS) if the intended use is "proper" and when the impact of the additional requirements on the approved mission plan would be minor. Requirements that are approved in this manner will be documented and forwarded to the Civil Applications Committee.









2

- When the intended use of the collected imagery could be construed to be "improper" and/or the late requests for imagery would have a major impact on the approved mission plan, the requests will be reviewed by the Civil Applications Committee before they are approved and forwarded to ICRS.
- 6. Review the draft guidelines on "proper use"


 There was a general discussion on the subject of "proper use."

 A definition of "proper use" as applied to the Committee's activities was developed and it will be included in a policy statement. It was requested that a legal review of the statement by CIA be obtained by Joe Baclawski. This statement will be considered by the Committee for approval at its next meeting (see enclosure 3).
- 7. Status of the User Agency Briefing

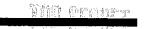
 The proposed user agency briefing will be at NASA Headquarters

 at 0930 hours, September 10, 1976, and will be conducted at the

 Secret level. An outline for the briefing and a list of agencies
 to be invited were reviewed and modified by the Committee (see
 enclosure 4). The invitations will be restricted to Federal







一个可以下了部分的企业的特殊的企业的企业的企业的企业的企业。



5

agencies but the list will be expanded to include departments that are currently utilizing materials from the systems. Since the briefing will be presented at the Secret level, these departments may wish to take the opportunity to expose other officials in their organization to the systems.

Comments on Security Control Manual Joe Baclawski presented the background, description, and status of the new TALENT-KEYHOLE Security Control Manual.

He requested that a review and written comments of the manual be forwarded to him from members of the Committee by April 23.

9. Next Meeting

The next meeting of the Committee will be June 4 at 1330 hours at the Special Mapping Center.

Enclosures 4



Paga de el de pagar.

DELEGIE PARLEM ONLY

ENCL 1


DECLASSIFIED

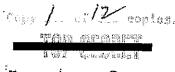


115.864081 75

Civil Agency Collection Requirements

The civil requirements for panoramic photocoverage were submitted by the Corps of Engineers-CW, Environmental Protection Agency, Forest Service, Bureau of Land Management, National Ocean Survey, Soil Conservation Service, and the Geological Survey. The enclosed graphics at a scale of approximately 1:20,000,000 identify requirement areas in the conterminous U. S. and Alaska as requested by the individual agencies. In addition, the requirements for mapping camera system coverage for Bureau of Land Management, Geological Survey, and National Ocean Survey in Alaska are included. The planned use of the acquired coverage is presented on the following pages.



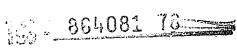


ross of I passes





2

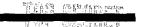


Corps of Engineers (CE)

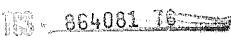
<u>Area</u>	<u>Application</u>
1	To support environmental analysis of the impact of the Dickey-Lincoln Dam project on vegetation and on wildlife habitat, and for linear mapping in support of seismic studies.
2,3	Remote Sensing Demonstration Project Area-to support studies of the feasibility of applying all types of remote sensing systems to the Corps projects. The data will be used to perform analysis of the impact of these projects on the environment.

DECLASSIFIED

E Pege 2 of J. posses.



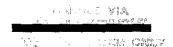
1. entrois and the state of th



Environmental Protection Agency (EPA)

The EPA will utilize the requested imagery is support of on-going environmental monitoring projects.

<u>Area</u>	Application
1	To support a point and a non-point survey of the Connecticut River Basin for use in designing a new program for monitoring pollution sources.
2,3,4	To support an on-going study of the impact of land-use on water quality, and to assist in level III land-use delineation in the Genessee River, the Lake Superior, and the Mil/waukee basins.
5	To support strip mine inventory program already underway. The first phase of the project involved the use of Landsat imagery to locate the mines. The second phase will involve making measurements of reclaimed and active areas using the panoramic imagery. Some slope analysis will be done to determine whether or not old strip mine areas are being leveled to their former topographic configuration.
6	To support a non-point survey in the 4-corners area, and to assist in the development of a plan for monitoring power plants in the same area.





Pass 3 of 9 pages.




White Hall

in a second to the contribution of the property of the contribution of the contribution of the contribution of

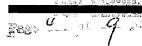
Forest Service (FS)

The coverage requested by the Forest Service will be utilized to support four basic programs; (1) 1:126,720-scale National Forest Map Revision, (2) Forestry Incentives Program (FIP), (3) Forest and Rangeland Renewable Resource Planning Act (RPA) projects, and (4) Western Forest Insect Issues Study (WFIIS). Additional applications are as noted.

Area	Application
1	Assessment of Spruce Budworm damage to \$5,000,000 tree stand to assist in the formulation of management policy. Also, RPA Test Site.
2	Assist in the assessment of defoliation damage to northern hardwood forests by the Gypsy Moth. Also, FIP assessment area, and the RPA Test Site.
3	FIP assessment area and RPA Test Site.
4	FS-Region 9 National Forest map revision.
5	Chippewa-Superior National Forest map revision. Also, RPA Test Site.
6	Assist in the assessment of mortality in pine forest due to attack of Mountain Pine Beetles (WFIIS).
7	Assist in the assessment of mortality in pine forests due to attack of Mountain Pine Beetles (WFIIS). Also RPA Test Site.
8	Assist in the assessment of Spruce forest mortality caused by Engleman Spruce Beetles (WFIIS).
9	Support of Multidiscipline Resources Evaluation Study of soils, watershed potential, vegetation, forest classification, etc.
10	Assist in assessment of mortality in pine forests due to attack of Mountain Pine Beetles (WFIIS).
ŢT .	Support of effort to develop methods to inventory and assess harvestability of standing dead timber. Also, support joint EPA-FS study of impact of copper processing industry on vegetation. WFIIS area and RPA Test Site.









to the test of the health and the control of the co

5

National Ocean Survey (NOS)



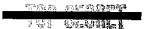
The coverage requested by NOS will be utilized in the revision of aeronautical and nautical charts. Revisions on aeronautical charts is a constant. limited to changes on the planimetric base. Revisions on nautical charts include piers, marinas, roads, landmark features and selected nautical aids.

Area	Application
1,6,8	Nautical Chart revision
2,3,7	Aeronautical and Nautical Chart revision
4,5	Aeronautical Chart revision

me I of I sugar

HARRIE CONTRACTOR CONT

able wa



-6

Soil Conservation Service (SCS)



Area

Application

1-4

The SCS will utilize the panoramic imagery in these areas to determine changes occuring in the distribution and extent of tree stands making up the "Windbreak and Shelter Belt" of the midwest and plains States. Information on the pattern of tree stand removal, quantity of trees removed, reasons for removal, and whether or not the stands are being replanted is required for this study.

5

The SCS will utilize coverage of this area to develop a sampling technique for determining the land-use patterns of this South Dakota watershed. The information obtained in this pilot project may be used to develop an Environmental Impact Statement for the subject area.

6

The SCS plans to use the panoramic coverage of the Kentucky River to analyze the land-use patterns (agricultural, commercial, industrial, etc.) in a sub river-basin.

CONTROL SYSTEM ONLY

t see the see the

Pesse 6 of 9 pages

A PERSON DE LA LECTURA DE LA COMPANSA DE PROSENTA DE LA COMPANSA DEL COMPANSA DE LA COMPANSA DEL COMPANSA DE LA COMPANSA DEL COMPANSA DE LA COMPANSA DEL COMPANSA DE LA COMPANSA DEL COMPANSA DEL




7

TE - 364081 TG---

U.S. Geological Survey (GS)

The GS will utilize the acquired coverage as the primary compilation source for the planimetric revision of 1:24,000-scale and 1:250,000-scale topographic maps, the planimetric update of 1:100,000-scale maps, and the delineation of land-use. The USGS coverage request also reflects requirement areas to complete the image data base. This was a Federal Mapping Task Force recommendation.

CONTENT SABLEM ON'A



APIG: #240 HE & CONTOUR HE PAIGE FAIRE AND THE PAIGE FAIRE FAI



-8




National Ocean Survey (NOS)


The pan coverage requested in the Cook Inlet area of Alaska will be used for revision of nautical charts.

U.S. Geological Survey (GS)


The pan coverage requested by USGS will be utilized to complete mapping of areas not covered by 1:63,360-scale maps, especially in the areas of the Naval Petroleum Reserve #4 and the south-half of the Alaska pipeline.

Area	<u>Application</u>
1	Alaska Pipeline
2	Naval Petroleum Reserve #4
All other	1:63,360-map compilation





TY TYPE SELECTION DEPLACEMENTS OF BELLETING DE LE SELECTION DE



9



National Ocean Survey (NOS)

The frame coverage requested in the Cook Inlet area of Alaska will be used for horizontal basic control extension.

U.S. Geological Survey (GS)

The frame coverage requested by USGS will be used for extension of control into unmapped areas, and for possible compilation of maps at scales of 1:63,360, and 1:250,000.

FOR SERVICE SERVICES

falle va

Paso Line 9

appropriate for the contract of the contract o

Declassified on Oct 14, 2022 following review by multiple agencies.

Report of Meeting

Number 5

766 <u>864126-76</u>

.000 25 1976

Held at the Special Mapping Center, USGS, Reston, Virginia 1330-1600 Hours, June 4, 1976

ATTENDANCE

Members, Alternates and Observers

William A. Radlinski, Chairman

Roy E. Fordham, Executive Secretary

Harold Strickland, Agriculture

John W. Jarman, Army

Albert C. Trakowski, EPA

James R. Morrison, NASA

Joseph A. Baclawski, COMIREX

William P. Durbin, DMA

(b)(3)

Others

Fred J. Doyle, USGS

Robert Holmes, EPA

Clifton E. James, EPA

Merle E. Southern, USGS

Corr 1 as 12 coples.

Trades Con Grant T

Page 1 of 1 pages.

CONTROL DELEGER SEELS

DECLASSIFIED

(b)(6)

THE THE COLUMN TO THE TENTON TO THE TENTON TO THE TENTON THE TENTO

科罗的 包含5	化学以中心 法决定的 _{中国地}
8 6.50	A Route Land

4.9	86	Ļ	4	2	6	mp n'y	9

1. Approval of Agenda

The proposed agenda was approved with the addition of three discussion items.

- Letter from DMA, dated 5 May 1976, subject, DMA Pilot
 Digital Operations and a proposed curriculum on Automated
 Cartography with George Washington University.
- Remote Earth Imagery Policy Paper, dated May 28, 1976.
- Status of Missions 1211 and 4346.
- Approval of Report of Meeting on April 12, 1976
 The Report of Meeting on April 12 was approved.

Item 10 (Status of Mission 1211).

. Clarification of item 4 concerning (b)(1)

coverage is given in this report in Agenda

(b)(1) (b)(3)

3. Approval of Working Group Guidelines

The Operational Guidelines for the Civil Applications Committee Working Group were approved with the following changes:

Para II C. Submission of Late Requirements

First sentence - "In unusual situations,"

was changed to read - In urgent situations.

Second bullet - the phrase "after confirming the urgent nature of the request" was added to the first sentence.

THE THE TENNESS OF THE TOTAL T

run galante. I. Page 2 of £ presus. Bopy 4 02 /2 copies.

HANGLE VIA

CONTROL SYSTEM ONLY

TOTAL OF STREET

地名加利斯德·西克尔克·西尔·西尔·西尔·西尔特拉德斯克特尔拉尔斯 (斯特拉斯特斯拉克斯克里斯克利克斯克斯克克克·巴克克克克克

		2
TAA		864126-76
100	922	0.04720.0

(b)(1) (b)(3)

	E The Comments of the Comments
4.	Review of Justifications for Mission 1212 Requirements
	The requirements for Mission 1212 were approved as stated in
	Enclosure 1 of the last report of meeting
5.	Approval of Statement on "Proper Use"
	The signature block on the certification statement was changed
	to delete "Head of Agency" and to add the following:
	Responsible Official Date
	Agency

The policy statement is under review by the CIA. Joe Baclawski will provide a progress report at the next Committee meeting on July 27, 1976.

6. Status Report on User-Agency Briefing

For technical reasons, the auditorium at NASA, HQ will not be

available for the User-Agency briefing. Two alternative sites

(CIA-Langley and Bldg. 213-NPIC) will be investigated to

determine if the briefing could be presented at one of the

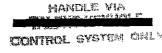
sites on or about September 10.

The Corps of Engineers requested that the briefing topic Coastal and River-bank Erosion Studies be deleted and replaced
with a new topic - Resource Inventories. The Environmental
Protection Agency requested that the topic - Pollution Source
Inventories be substituted for Resource Inventories.

topy in of the copies.

DY THE SECOND DESCRIPTION OF VZ)
AUTOMATICALLY REPLACEMENT OF VZ)
AUTOMATICALLY REPLACEMENT OF VZ)
AUTOMATICALLY REPLACEMENT OF VZ)

THE MEASURE PRINTS



Authorities and the second

And and the second terms of the second secon

163 - 664126-76

Security guidelines for the briefing graphics were issued by COMIREX (TCS-5254-76) on April 8.

7. Security Control Manual

The Draft TALENT-KEYHOLE Security Control Manual, which was reviewed by individual members of the Committee prior to this meeting, is in the final review process. Dr. Baclawski indicated that the document may be issued within the next three months.

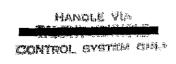
- There was complete agreement of the Committee that it would be beneficial for the civil agencies to coordinate with DMA on Pilot Digital Operations and that the Chairman should meet with the DMA Steering Group "from time to time". Agriculture, Environmental Protection Agency, Interior and National Ocean Survey (by copy of memo), indicated an interest in participation at the DMA project manager level that is chaired by Dr. Joseph Del Vecchio. A reply will be sent to DMA indicating our
- 9. Remote Earth Imagery Policy Paper
 A draft of the Remote Earth Imagery Policy Paper dated May 26, 1976,
 was discussed by the Committee. The final draft will be circulated
 to interested agencies for formal clearance.

interest. (This was subsequently done on June 10, 1976).

Dopy La of 12 suplants

PY WILL CAREFUL OF LANGUAGE THE CAREFUL OF EXCEPTIVE OF EXCEPTIVE OF THE CAREFUL OF CARE

The orange workers Page A. of E. 198398



Tan orant

108 <u>864126-76</u>

The main point of discussion by the Committee was Issue #2, Option B, Sub-option B-1 Extend the Charter committee to cover domestic requirements of all U.S. civil users. The term "non-federal civil users" as used in the document is not defined. The consensus of the Committee was that the inclusion of all non-federal (State and local governments as well as industry and private users) would be almost impossible to manage.

Note: Following the meeting, the Department of State was contacted in reference to the policy paper. The following items were clarified:

- Interested agency this term includes all agencies represented on the Space Policy Working Group.
- Non-federal civil user the author's intent was to include State and local governments as well as commercial enterprises under this title. A footnote will be added to the final draft to clarify this point.

10. Status of Mission 1211

The final summary of Mission 1211 is as follows:

	Requirement Area (nautical sq. mi.)	Acceptable Coverage (nautical sq. mi.)	
Stereo panoramic	477,000	50,000	
Mono panoramic	431,000	129,000	
	То	tal 179,000	
Mapping Camera System	464,000	67,000	
		Copy of L	& cuples

THE THE STREET OF THE STREET OF THE STREET S

Paris Secretary

MANDLE VIA

WAR CEARET

ت.

Regarding the concern of the Committee over its responsibility for civil users requests for classified overhead photography of the U.S. that may not be submitted through the Committee for Classified Overhead Photography of the U.S., it was agreed that it was the responsibility of COMTREX to see that all civil agency requests for coverage are processed through the Committee in accordance with its basic charter, and that the Committee has no policing responsibility for any such requests which are not submitted to it for processing.

The	e coverage of the	area	was	not	in c	ontradicti	on
to	such a policy inasmuch as there	was	no re	eques	t fo	r coverage	!
of	the U.S.						

(b)(1) (b)(3)

11. Status of Mission 4346

The mission is completed but none of the materials have been delivered to the Special Mapping Center. A report by ICRS/NRO indicated the following results:

Total Targets	Gross Attempts	Number Acquired
47	104	44

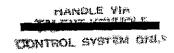
12. Next Meeting

The next meeting of the Committee will be July 27 at 0930 hours at the Special Mapping Center.

DY TRUST CASSIFIED OF THE STATE OF THE STATE

TON OF OBSERVED A THE ACT.

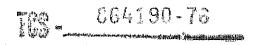
Copy 11 of 12 copies.



Declassified on Oct 14, 2022 following review by multiple agencies.

Report of Meeting

Civil Applications Committee



come La of let corion

Held at the Special Mapping Center, USGS, Reston, Virginia 0930-1115 Hours, August 30, 1976

ATTENDANCE

Members, Alternates and Observers

William A. Radlinski, Chairman

Roy E. Fordham, Executive Secretary

Harold Strickland, Agriculture

Wilbur H. Eskite, Commerce

H. Matthew Bills, EPA

James R. Morrison, NASA

Charles Murphy, NRO

(b)(6)

Dr. Joseph A. Baclawski, COMIREX

Dr. Kenneth I. Daugherty, DMA

Others

INFORMATE TO BETTERNING

Clifton E. James, EPA

Cdr. James Collins, Commerce

Frederick Doyle, USGS

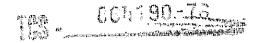
Merle E. Southern, USGS

(b)(3)

HAMAE VIA

ENERGY FROM CENTERS DESIGNATION OF ANESTREE OF ANESTRE





1. Approval of Agenda

The proposed agenda was approved with the addition of two discussion items.

0	Status	\mathbf{of}	Missions	1212,	4346,	and	4347.

•		(b)(1 (b)(3
		(- /(-

- Approval of Report of Meeting on June 4, 1976
 The Report of Meeting on June 4 was approved as written.
- 3. Approval of Statement on "Proper Use"

 The policy statement is still under review by the CIA.

 Dr. Baclawski will provide a report at the next Committee meeting.

Committee Position on Policy Paper

It was agreed at the January 23, 1976, meeting that the Committee should not take an official position on the unclassified systems included in the study on the Civil Uses of Satellite Sensor Data.


It was agreed, however, that it would be appropriate for Committee

members to review the report and to submit individual agency comments. It was also agreed that when unclassified items affect the areas of concern to the CAC, the Committee will take an official position.

In compliance with the Committee's position, the draft of the Remote Earth Imagery Policy Paper, dated June 25, 1976, was circulated to interested civil agencies for review and comment.

TEST CONTROL SERVICE AND CONTROL OF EXPERITE CONTROL OF EXPERITE CONTROL OF C









2

Items of concern to the Committee are as follows:

• Issue Number 2, Sub-option B-1, "Extend the charter of the Interior chaired committee to cover domestic requirements for high resolution imagery of all United States civil users."

The Committee believes that to expand the charter to include State and local governments as well as commercial enterprises would result in an unmanageable task for the Committee as presently structured.

• Issue Number 2, Sub-option B-2, "Explore the possibility of expanding the KH-9 intelligence program, making a portion of the capacity available for domestic requirements of civil users."

The Committee is in agreement with this recommendation and is awaiting further contacts from the Director of Central Intelligence.

• Recommendation Number 1, "That civil programs be permitted to utilize acquisition resolution of no better than 10 meters on an open worldwide basis with better resolution being considered on a case-by-case basis."

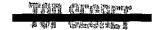
The Committee has no objection to this recommendation.

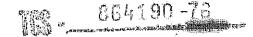
All other recommendations (Number 2 through Number 5), were

THE THE SECOND DELECTION OF THE CAC.

THE SECOND OF TH

CENTROL SYSTEM ON





3

(b)(1)

(b)(3)

5. Status of Security Manual

Dr. Baclawski stated that the comments received from the CAC concerning the draft TALENT-KEYHOLE Security Control Manual were being incorporated into the final draft. Although Dr. Baclawski indicated that the document may be issued within the next month, issuance could be delayed by the ongoing review of the document at a higher level. There may also be a delay is included in the manual.

5. Status of Plans for User Agency Briefing

The User Agency Briefing is now scheduled for presentation
on October 15, 1976, 1330 hours, at CIA Headquarters, McLean,

Virginia.

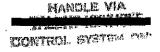
The letters from the Secretary of the Interior to the other agencies inviting representation at the briefing have been typed and are ready for distribution. In addition to those agencies now being invited, the Committee agreed to include the Tennessee Valley Authority.

The Committee was advised that the Working Group has scoped the briefing and had a "dry run" on August 18. The Committee agreed that another "dry run" at the CIA facility would be appropriate and should be included on the agenda for the next CAC meeting. Mr. Fordham will make arrangements for the meeting to be held at the CIA Headquarters, either October 5,

6 on 7. (Note: Subsequent to this meeting, arrangements

PERSONAL TRANSPORTED AND THE PERSONAL PROPERTY OF THE PERSONAL PROPERTY

A con descriptions







4

were confirmed to have the meeting at the CIA auditorium on October 6 at 0930 hours.)

7. Status of Missions 4346, 4347, and 1212
The materials from Mission 4346 have been received at SMC.
All civil agencies that have received KH-8 coverage are to provide Mr. Fordham a report on utilization of materials as soon as possible.

Requirements for Mission 4347 have been received from the civil agencies. A total of 42 separate targets were requested by the civil community and all were incorporated into the file and transmitted to ICRS.

Major Nordburg briefed the Committee on the United States coverage obtained to date on Mission 1212. Preliminary evaluations indicate that the expended panoramic film will return a higher amount of cloud free photography than had been predicted by the mission simulation.

SMC has received one set of film positives and negatives of the Mission 1212-1 coverage, including color exposures.

8.		 	
			(b)(1) (b)(3)

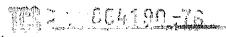
THE STREET HAS SERVED NOT ASSESSMENT OF THE STREET TO SERVED THE STREET TO SERVED THE STREET THE SERVED THE SE

1 (9) Vis. 250 (1)

FANDLE VIA
CONTRUL GUSTEM CHI



Control of the second of the s



(b)(1) (b)(3)


9. Next Meeting

The next meeting of the Committee will be at the CIA auditorium in McLean, Virginia, on October 6 at 0930 hours.


AP FILE

APPLICATION OF THE PROPERTY OF THE PROPERTY OF THE STREET AND THE PROPERTY OF THE PRO

The series of



TOP OF ORT



Declassified on Oct 14, 2022 following review by multiple agencies.

Report of Meeting

Civil Applications Committee

Copy it of Liveries.

OCC 22 1976

Held at the Special Mapping Center, USGS, Reston, Virginia 0930-1145 Hours, November 9, 1976

ATTENDANCE

Members, Alternates and Observers

William A. Radlinski, Chairman

Roy E. Fordham, Executive Secretary

Harold Strickland, Agriculture

John Jarman, Army

John W. Townsend, Commerce

Clifton E. James, EPA

James R. Morrison, NASA

Charles Murphy, NRO

Joseph A. Baclawski, COMIREX

William P. Durbin, DMA

Others

Frederick Doyle, USGS

Malcolm J. Stephens, USGS

CONTROL SYSTEM ONE

Tage 1/ of 2 pages.

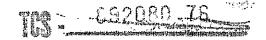
EXEMPT FAMILY REPLANSIFIED ON MEMORY AND A STREET OF EXECUTIVE SAVER 11862
EXEMPTICAL BATEGORY ED (2)
AUTOMATICALLY RESLASSIFIED ON MEMORY AND AUTOMATICAL PROPERTY OF THE PROPERTY OF T

PAPOSSIBLE TO DETERMINE

TAN GEANET

C06888399 DECLASSIFIED

ingly (strongling)



Approval of Agenda

The proposed agenda was approved with the addition of two discussion items.

o Release of Decompartmented Materials to a
Corps of Engineers Contractor

	(b)(1
.0	(b)(3

- 2. Approval of Report of Meeting, August 30, 1976
 The Report of Meeting on August 30 was approved with the following two amendments:
 - o page 1, paragraph 4, line 6--delete the word "unclassified"
 - o page 3, paragraph 1, line 5--substitute the word "approval" for the word "issuance"
- 3. Critique of User Agency Briefing

 The User Agency Briefing was held at the CIA auditorium on

 October 15. There were 167 people in attendance (216 had

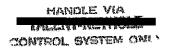
 provided clearances to attend). The general reaction to

 the briefing was favorable. It stimulated interest in some

 new areas that has resulted in the scheduling of additional

 meetings with several agencies.





Pose 2 of 2 pages.

Ton Grover

DECLASSIFIED



2

There was a discussion on the disposition of the tape recordings of the briefing. The tapes have not been transcribed and there are no plans to accomplish this task. Instead, the tapes will be retained by the Committee at SMC and will be available for reference.

4. Approval of Statement on "Proper Use"

The DCI staff officers reviewed the draft policy statement on the "Proper Use of TALENT-KEYHOLE Imagery and Information by Civil Agencies." The comments and a revised statement (attachment No. 1) that were provided by COMIREX were reviewed and approved with only a minor editorial change.

In order to assist in the administration of the policy, it was suggested that two actions be accomplished.

- o A legal briefing should be scheduled to explain the meaning of such terms as "legal rights of U.S. persons," "violation of applicable laws," etc., as they apply to this policy statement.
- o Each user agency should submit a certified list of uses to the Committee for approval. Thereafter, the certification will be submitted only for an intended use that did not appear on the approved list.

HANDLE VIA

OY TESA
EXEMPT FROM GENERAL DECLASSIFICATION
SCHEDULE OF EXECUTIVE GREED 11652
EXEMPTION ONLEGGRY EN CZ
AUTOMATICKALY DECLASSIFIED ON.
BUTGOSTFLE TO PETERBURE



Page 3 of 5 pages.



692080 76 118

5. Approval of Civil Requirements

Requirements for Mission 1213 and 4347 were submitted to the Committee for approval. (attachment No. 2 and 3)

The Committee reviewed the individual agency submissions and approved the composite requirements and priorities that had been established by the Working Group. Mr. Fordham was asked to submit the graphics and written justifications for the intended uses to the Committee in the future in sufficient time to permit the members to review them prior to the Committee meeting.

6. Issue Paper

The Committee was informed that the final draft of the issue paper "Policy on Remote Earth Imagery" had been reviewed and was being prepared for transmittal to the President. (Subsequent to the meeting, the Chairman received the final copy with the notification that the document had been forwarded to the President on November 9.)

7. Other Items

o Release of Classified Materials to a Corps of
Engineers Contractor

CLASSIFIED

EY TEIL-I

EXEMPT FROM GENERAL REPLASSIFINATION

SOMEDHE OF EXPERTIVE ORDES

EXEMPTION CATEGORY ED (2)

AUTOGRAFICALLY RESLASSIFIED ON

EXPOSSIBLE TO DETERMINE

CONTROL SYSTEM ONLY

rese 4 of 5 peges.





TC 592080 76

4

The Corps of Engineers had requested COMIREX approval for the decompartmentation of some KH-9 materials on September 21. The request was presented to the Committee by Dr. Baclawski on October 6 at the dry run of the User Agency Briefing. The Committee was asked to rule on the intended use and concluded that it was a "proper use." This was reaffirmed for the record at this meeting. The materials will be decompartmented at SMC for use in the research of change detection techniques by the Goodyear Aerospace Corporation.

o	Status of	M 1213 L	aunch	
	Mr. Murphy reported t	hat the		(b)(1) (b)(3)
			Mission 1213	(5)(0)
	is scheduled for launch in	uary. However,		
	changes in the schedules co	uld occu	r and result in	
	delays of 30 - 60 days			

8. Next Meeting

The next Civil Applications Committee meeting will be held on January 11, 1977, at 9:30 a.m., at the Special Mapping Center, Reston, Virginia.

Enclosures 3

DY 200-1
EXEMPT FROM GENERAL DECLASSIFIES OF EXECUTIVE COSTS 11682
EXCEPTION CATEGORY OF (2)
AUTOMATICALLY DECLASSIFIED OF CATEGORY OF CAT

a car carreday i

TOUTHOL SYSTEM ON!

Page 5 of 5 pages.

892081-76

DIRECTOR OF CENTRAL INTELLIGENCE

Committee on Imagery Requirements and Exploitation

5 October 1976

Copy of Lagres

MEMORANDUM FOR:

Committee for Civil Applications of Classified

Overhead Photography of the United States

SUBJECT

Draft Policy Statement

- In accordance with the Committee's request, the draft Policy Statement on the "Proper Use of TALENT-KEYHOLE Imagery and Information by Civil Agencies" has been reviewed by the pertinent DCI staff officers,
- Both the Office of the General Counsel and the COMIREX Staff agree that the draft provisions are acceptable as a general statement of policy, and represent a necessary step in implementation of the CAC oversight responsibilities. We do, however, have suggestions for revising details in the Policy Statement as indicated in the following paragraphs and as reflected in the attached revised draft.
- The references to "TALENT-KEYHOLE Imagery and Information" can and should be replaced by references to "imagery derived from classified overhead imagery systems." Also the reference to TKH-1 in the classification stamp should be replaced by "the DCI." Making these substitutions will permit issuance of the Policy Statement outside the TALENT-KEYHOLE Security Control System at the SECRET NOFORN classification, and will thereby facilitate the Committee's interactions with other user agencies.
- It is also suggested that the citations of the National Security Act of 1947 and of the Privacy Act of 1974 be replaced by the generalized, but more inclusive phrases indicated in the attached draft since there are other laws and regulations that are also relevant.

Róland S. Inlow Chairman

Attachment

F FROM CENERAL DECLASSIFICATION OF E. O. 11652, EXEMPTION CATEGORY: 1, (2) (3) or (4) (circle one or more) TOMATICALLY DECLASSIFIED UN Impossible to Determine

ess impossible, insert date or event)

WARNING NOTICE SENSITIVE INTELLIGENCE SOURCES AND METHODS INVOLVED



POLICY STATEMENT

PROPER USE OF CLASSIFIED IMAGERY AND DERIVED INFORMATION BY CIVIL AGENCIES

One of the responsibilities of the Committee for Civil Applications of Classified Overhead Photography of the United States is as follows:

> "oversee civilian agency uses of classified photography in a manner designed to avoid any concerns that domestic photographic coverage is being used improperly."

Proper use is defined as the utilization of imagery and information derived from classified overhead imagery systems that is in support of Congressionally approved programs of the user agency, and that is not in violation of applicable laws, including the statutory authority of the user agency, nor inconsistent with the Constitutional and other legal rights of United States persons.

Proper use also requires compliance with all security regulations and guidelines issued by the Director of Central Intelligence and other restrictions that are applicable to information, materials and imagery derived from classified overhead imagery systems.

User agencies will submit the following statement with each request for information, materials or imagery derived from classified overhead imagery systems certifying that the intended use will be in accordance with the above.

I certify that the intended use of the requested information, materials or imagery derived from classified overhead systems is in support of Congressionally approved programs of the user agency, and not in violation of applicable laws, including the statutory authority of the user agency, nor inconsistent with the Constitutional and other legal rights of United States persons. Applicable security regulations and guidelines and other restrictions will be followed."

Responsible Official	Date
Agency	Pago mil of all pages
SMC 0058-76	CLASSIFIED BY DCI *Exempt from General Declassification Schedula of Executive Order 11652
Copy 1. of 12 copies.	Exemption category # 28(2), (3) AUTOMATIC &LLY DECLASSIFIED ON DATE IMPOSSIBLE TO DITTERMINE

WARNING NOTICE Sensitive Intelligence Source and Methods Involved CIVIL AGENCIES
PANORAMIC REQUIREMENTS FOR MISSION 1213

092082-78

Copy	2000	S.A.	12	Doğa	
TOTAL					
Sq NM)					
	-				

Area	Priority	ACAT	Requirements (Sq NM)	Copy TOTAL (Sq NM)
US	Special	901	0	0
I	1 2 3	902 903 904	86,600 80,800 191,200	358,600
II	1 2 3	905 906 907	37,600 61,000 87,400	186,000
III	1 2 3	908 909 910	50,400 86,000 152,600	289,000 833,600
Alaska	1 2	911 912	91,600 223,400	$\frac{315,000}{315,000}$ $\frac{1,148,600}{1}$

CIVIL AGENCIES MAPPING CAMERA REQUIREMENTS FOR MISSION 1213

Area	Priority	MCAT	Requirements (Sq NM)	TOTAL (Sq NM)
Alaska	1	17	156,000	
	2	20	47,600	
	3	21	25,400	
	4	22	22,600	251,600
Antarctica	1	18	39,400	
	2	19	45,200	84,600
				336,200

Page 1 of 1 page.

CI TOU-1

EXEMPT FEEL CENERAL DECLISHINGATION
SOURDULE OF EXECUTIVE DRIVED 11858
EXEMPTION CATEGORY 60 (2)
AUTOMATIGALLY DECLISHED ON
UNDOSHILE TO CETEMBINE

- MENDER

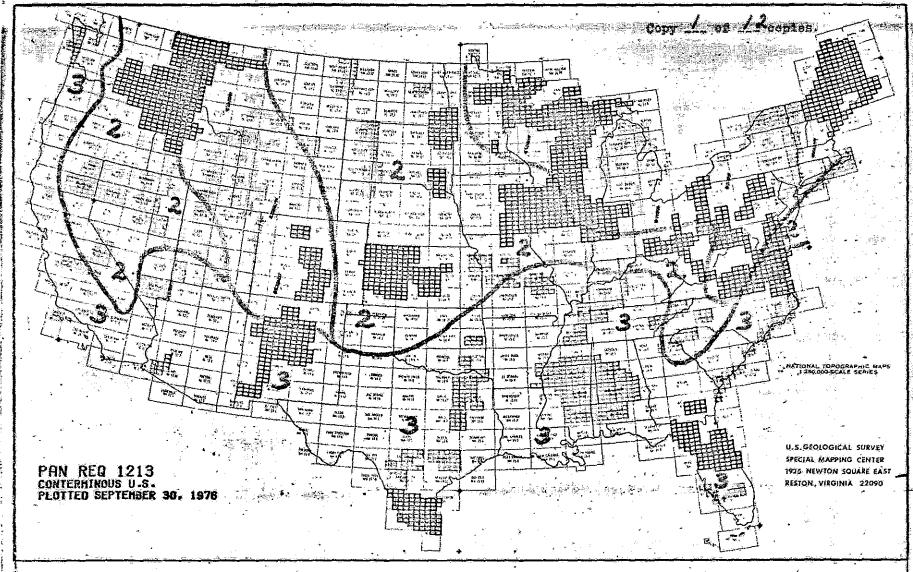
HANGLE VIA

 \circ

 ∞

 ∞

 ∞ ω 9 0



Area 1 - 1 Apr. - 30 Cct

TE THE TEST OF STREET, DESCRIPTION OF STREET, THE STREET, DESCRIPTION STREET, DESCRIPT

TEACHER OF HEAT OF THE CONTROL OF TH

The president of the familiar

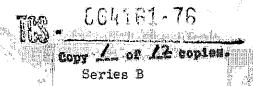
Area 2 - 1 Mar - 30 Nov. Area 3- Year Around

HANDLE VIA



United States Department of the Interior

CECLOGICAL SURVEY RESULTATION OF THE PROPERTY OF THE PROPERTY



August 10, 1976

Memo randum

MIT FROM GENERAL DEPLACEIFICATION

CHEDILE DE CARCUTIVE GEDEN 11852

AUTOMOTICALLY DEPLACEMENTS OF BROSSIERS TO THE TRANSPICTOR

To:

John J. Schadegg

From:

Roy E. Fordham

Subject: Request for KH-8 Coverage

A number of the civilian agencies that are charged with responsibility for the development and prudent utilization of the nation's natural resources have been using KH-9 coverage to carry out their mission. Some of these agencies have requested KH-8 coverage in support of ongoing projects related to the inventorying and monitoring of natural resources, the detection of problems affecting the natural development or replenishment of replaceable resources, and the implementation of programs to assure continued availability of those resources. The target areas for which KH-8 coverage is requested were selected on the basis of the following study and/or mapping program requirements:

, 2	Target(s)	Agency	<u>Application</u>	Type Coverage
,	24-33	FS	Repetitive coverage over areas in- cluded in the Forest Incentives Program to monitor changes in vege- tation and to evaluate the effect of forestry practices.	Stereopairs, color photography
	48-54, 56-62	nos	Determine the position of landmark features (e.g. micro-wave towers, water tanks, piers, etc.), and perform general shoreline revision on nautical charts.	Stereopairs and angle constraint of no more than 15° obliquity; no film restriction.
	55	NOS	Determine the local position of small canals in Florida.	Stereopair and angle constraint of no more than 15° obliquity; no film restriction.
	63-68	SCS Lassived	Identify and measure land cover and land use in the Colorado River Irrigation Project.	Stereopairs, color photography

TOP CEWEINS

HANDLE VIA

Let's Clean Up America For Our 200th Birthday

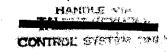
Vega / . 2 2 sayes

C06888399 DECLASSIFIED

Closure 3 61-76 of /2 paptes.

Target(s)	Agency	Application ,	Type Coverage
69-70	SCS	Land cover identification for sedimentation studies.	Stereopairs, color photography
71	EPA	Refinery and land-use study in the area of Eastport, Maine.	Stereopair, color or B&W photography
72	EPA	Support a study on soil salinity in the vicinity of Hamlin, Texas.	Lateral pair, B&W photography
73-77	USGS	To supplement cloud-obscured areas of existing source materials used for the interim revision of 7.5-minute quadrangles.	Monoscopic, B&W film

BY TEM-1
EXEMPT FROM GENERAL GENERATION OF EXHIBITION GENERAL TURSZ
SCHEDULE OF EXHIBITION GENERAL TURSZ
EXEMPTION GATEGORY
AUTOMATICALLY EFOLGATION ON CONTROL OF THE STATEMENT OF THE STATEMENT



Pogo 2

Declassified on Oct 14, 2022 following review by multiple agencies.

13 · _ 664024-77

Report of Meeting

Gopy 1 of 12 copies.

Civil Applications Committee

FEB 24 1977

Held at the Special Mapping Center, USGS, Reston, Virginia 0930-1115 Hours, February 10, 1977

ATTENDANCE

Members, Alternates and Observers

William A. Radlinski, Chairman

Roy E. Fordham, Executive Secretary

Harold Strickland, Agriculture

John Jarman, Army

Cdr. James Collins, Commerce

A. C. Trakowski, EPA

Charles Murphy, NRO

Joseph A. Baclawski, COMIREX

Kenneth Daugherty, DMA

(b)(6)

Others

Ray Allison, FS

Dick Gilbert, SCS

Karl Bergsvik, BLM

Major Donald Hall, NRO

Matthew Bills, EPA

Robert Holmes, EPA

Frederick Doyle, GS

Clifton James, EPA

Lawrence Fritz, NOS

Jay Stephens, GS

John Gerlach, NOS

TRIE-1 CACEST FROM GENERAL DEGLASSIFICATION PAGEST THE UPGENER CAGASTICATION OF THE CAGASTICATIVE CAGA

ran orancı

DECLASSIFIED

CONTROL SYSTEM ONLY

Page L. of J. pages.

(b)(3)

TON OFORT

TA	854024-77	
题 化加热剂	Martin and the second of the s	44

Copy _ of /2 copies.

- 1. Approval of Report of Meeting, November 9, 1976
 The Report of Meeting on November 9 was approved. However, it was noted that there were two outstanding actions from that meeting that remained to be resolved:
 - A legal briefing should be scheduled to explain the meaning of such terms as "legal rights of U.S. persons," "violation of applicable laws," etc., as they apply to the "Proper Use" policy statement.
 - Each user agency should submit a certified list of uses to the Committee for approval. Thereafter, the certification will be submitted only for a proposed use that had not been previously certified. This action will be initiated by the Working Group.

2.		(b)(1) (b)(3)
	Chairman, ICRS), discussed the new procedure, using the COMIREX Automated Management System (CAMS), for	(b)(3) (b)(6)
	tasking the KH-8, -9, The coverage	(b)(1) (b)(3)

OY TEN-4 CLASSIFICATION CENTRAL DECLASSIFICATION CONSEQUE OF EXPOSITIVE DRICE TISSE EXEMPTION CARECOUT 50 (2) AUTOMOTICALLY DECLASSIFIES ON CAPOSSIFIE TO DEFENSE

DECLASSIFIED

CONTROL SYSTEM ONLY

Page 2 of Z pages.



表表上,一种在一种成功,在1000年,中的4000年的高级的数据的1000年的1000年的1000年的1000年的1000年的1000年的1000年的1000年的

115 - 264024-77 copy / of /2 copies.

requirements in support of civil agency applications must be entered through a TTY terminal using the CAMS procedure. It was recommended that the Geological Survey should submit a request for a terminal to be located in the E-l building, to which the Chairman agreed.

(b)(1)
(b)(3)

3. Space Policy Review

The Assistant to the President for National Security Affairs has asked for a review of all space policies by the civil, intelligence, and military communities. The objective of this effort is to develop a National Space Policy. At a preliminary meeting on January 31, Colonel Rosenburg, National Security Council Staff member, distributed a package (TCS 889017-77) containing several draft proposals for "A Coherent U.S. Space Policy" to be reviewed in time to be discussed at a meeting

OY TEM-1
EXEMPT FROM CEMERAL DECLASSIFICATION
SCHEDULE OF PRECIPIVE CHIEF 14652
EXEMPTION CATEGORY 50 (2)
AUTOMATICALLY DECLASSIFIED ON
MAPOSSIBLE TO DETERMINE

TOO OFFICE DECLASSIFIED

CONTROL SYSTEM ONLY
Page 4 of Z pages.



TIS - 254024-77 copy / of /2 copies.

3

on February 8. The "civil" community was represented by participants from the Departments of Agriculture, Commerce, and Interior.

The meeting of principals was held on February 8 as scheduled, in the Old Executive Office building. Because there was a broad range of opinion on the subject of space policy and how it should be developed and managed, Chairman, David Aaron, Deputy Assistant to the President for National Security Affairs, decided to postpone the discussions and tasked each of the organizational participants to provide a position paper to him by February 15. This paper was to include critical issues, major policy questions, and time-critical problems that were assessed as being important to each organization. Interior, Agriculture, Commerce, and NASA submitted separate papers. The Corps of Engineers concerns were included in the Interior's response.

4. Requirements - Mission 1213

Mr. Fordham presented a revised version of the requirements for Mission 1213 which reflected a distribution of mono and stereo requirements. The use of the "mono mode" will provide for film economy since only one camera is used to satisfy the area requirement. It is anticipated that this economy will be reflected in an increase in total mission coverage.

BY TREAT

SCHEDULG OF EXCEPT DESCRIPTION

SCHEDULG OF EXCEPT ES (2)

AUGUSTIONLY DESCRIPTED ON

RESENTING CATEGORY ES (2)

AUGUSTIONLY DESCRIPTED ON

RESENTING



CONTROL SYSTEM ONLY
TORO 2 of Z popula.

TON OFFICE

105 - 364024-77

topy 1 of 12 copies.

It was noted that Geological Survey had received a memorandum from the Chief, Special Security Center, CIA, subject:

Interpretation of DCID 1/14. DCID No. 1/14, dated 13 May 1976, requires that programs will be instituted that require periodic reinvestigation of personnel that are provided access to Sensitive Compartmented Information (SCI). Paragraph 14 of the document states the minimum requirements for the reinvestigation are as follows:

"14. The scope of reinvestigations shall be determined by the SIO concerned based on such considerations as the potential damage that might result from the individual's defection or willful compromise of SCI and the availability and probable effectiveness of other means to continually evaluate factors related to the individual's suitability for continued access. In all cases, the reinvestigation shall include, as a minimum, appropriate National agency checks, local agency (including overseas checks where appropriate), credit checks and a personal discussion with the individual by trained investigative, security or counterintelligence personnel when necessary to resolve significant adverse information or inconsistencies."

EV TREAT CRASSIFICATION SCHEDULE OF EXECUTIVE CASES 11682
EXEMPTION CATEGORY 60 (2)
AUTOMATICALLY OCCLESSIFIES ON MATCHES CASES TO DETERMINE

Tan Groom

HANDLE VIA

Page 6 of Z pages.

Tan orang

168 m 264024-77

topy 1 of 12 popies.

Paragraph three of the memorandum from the Chief, Special Security Center states:

"3. Continued access to SCI by CIA employees requires a full field updated background investigation at five year intervals, regardless of whether or not additional SCI accesses are sought. This is based upon CIA's conviction that the minimum standards in paragraph 14c of DCID 1/14 do not provide an adequate level of personnel security."

The requirement for a full field updated background investigation at five year intervals does not seem to be in consonance with paragraph 14, DCID 1/14. Dr. Baclawski agreed to investigate the problem and provide more information at the next meeting.

6. Next Meeting

The next Civil Applications Committee meeting is tentatively scheduled for April 19, 1977, at 9:30 a.m., at the Special Mapping Center, Reston, Virginia.

BY TRH-1
EXEMPT FROM GENERAL DECLESSIFINATION
COEDULE OF EXECUTIVE CROSES 11652
EXEMPTION CATEGORY ES (2)
AUTOMASSICALLY CECLASSIFIED ON
MAPOSSURE TO EXTERNIBE

DECLASSIFIED

HANDLE VIA

Page Z of Z pages.

Carle da carlandada da da carlanda

Declassified on Oct 14, 2022 following review by multiple agencies.

864114-77

Report of Meeting

Civil Applications Committee

JUL 12 1977

Held at the Special Mapping Center, USGS, Reston, Virginia 0930-1200 Hours, May 10, 1977

ATTENDANCE

Members, Alternates and Observers

William A. Radlinski, Chairman

Roy E. Fordham, Executive Secretary

Harold L. Strickland, Agriculture

John W. Jarman, Army CE

Wilmont N. Hess, Commerce

Theodore M. Albert, ERDA

Matthew Bills, EPA

James Morrison, NASA

Joseph A. Baclawski, COMIREX

Charles Murphy, NRO

James Johnson, DMA

Others

Colonel Maurice Kurtz, Army

Robert Holmes, EPA

Frederick J. Doyle, GS

Malcolm J. Stephens, GS

Wilbur H. Eskite, NOAA

Cdr. James Collins, NOS

AND MAINTAIN

Lawrence Fritz, NOS

Copy / of /3 Copies

DECLASSIFIED



MANDLE VIA

exemply careful declarificates and approximate to the careful declarificates are careful declarificates and constituents and careful declarificates are careful declarificates and constituents are careful declarificates.

C06888400

DECLASSIFIED



o gall ghrain than this paratit than the first had been been the first than the f

	.,864114-77	
11 12 12	1880 CONTRACTOR STATES CONTRACTOR	

1. Approval of Agenda

The proposed agenda was approved with the addition of six discussion items.

- Update on Legal Briefing
- Five Year Security Clearance Update
- Requirements for Mission 1213
- U-2/SR-71 Aircraft Capability

• Requirements (b)(1)
(b)(3)

- DMA Use of TA3/P1
- Approval of Report of Meeting of February 10, 1977
 The Report of Meeting on February 10 was approved without change.
- 3. ERDA Membership

In a letter to the Chairman, Civil Applications Committee, dated March 3, 1977, Energy Research and Development Administration (ERDA) requested membership on the Committee. The members of the CAC were polled prior to this meeting and membership of ERDA on the Committee was unanimously approved. Mr. Ted Albert of ERDA's Environment and Safety staff was introduced as the ERDA representative.

4. National Space Policy Review
Fred Doyle presented a status briefing on the National Space
Policy Review. The Presidential Review Memorandum 23, dated

ET TEST.

CLEMPT 1928 GEREAU DESCASSIFICAÇÃOS

CHEMPTOS CATEGORITE DA 122

CHEMPTOS CATEGORITE DA 122

AUTOMASICALLY DESCASSIFICA DA

AUTOMASICALLY DESCASSIFICA DE

AUTOMASICALLY DESCASSIFICA DE

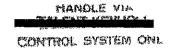
AUTOMASICALLY DESCASSIFICA DE

AUTOMASICALLY DE

AUTOMAS

ENT WWW.

DECLASSIFIED







2

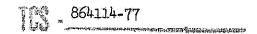
28 March 1977, directed that a comprehensive review of national space policy should be conducted by 1 July 1977. The Secretary of Defense is Chairman of the Policy Review Committee for this effort and he has organized the activity into three groups. The basic study is being performed by a small Study Group directed by a Steering Group composed of senior officials of the participating Departments and Agencies. The Steering Group, in turn, is responsive to the Policy Review Committee. Representatives from the civil community - Agriculture, Commerce, and Interior are serving as observers on the Steering Group. NASA is the only civil community representative with membership on the Policy Review Committee, Steering Group, and the Study Group.

The Committee reviewed the "Proper Use" statements that had been executed by USDA, EPA, GS, and NOAA. It was agreed that "Proper Use" statements, outlining the proposed applications of the materials should be submitted to the CAC for approval prior to requesting classified system coverage. Each agency requesting coverage on Mission 1213 had submitted a "Proper Use" statement, However, the

THE THE TENNESS OF THE TEN

HANDLE VIA





3

Chairman, CAC requested that <u>all</u> members of the Committee should submit a "Proper Use" statement before the CAC gives further consideration to and eventual approval of the existing agency certification statements.

Dr. Baclawski was asked to determine the level of classification that is required for the "Proper Use" statements.

6. Status of Manual

Dr. Baclawski reported that the draft of the new Security

Manual is still in the review process, and that COMIREX

had made favorable recommendations regarding Chapter 5.

If it is approved, image map products of NIIRS rating = 3

or less will be releasable as an "unclassified" image product.

In addition, the source material could be "decompartmented"

and downgraded so that the imagery may be used at field

offices if they are properly controlled in a secure environment. He indicated that the Manual should be issued in about

two months.

7. CE Proposal to Use Classified Overhead Photography

The Corps of Engineers (CE) contracted with Goodyear Aerospace Corporation to investigate the state-of-the-art in
methods of change detection using conventional imagery. The

DECLASSIFIED

CHARGESTEE ON DEATEACHER WALDOWNETTA DESTEROLER ON PERSONSE DA EXECUTAR DESTER LIEVE EXEMPLEME CEATENT DESTER LIEVE AND MANUETTA DEATEN ON EXEMPLEMENT DESTER LIEVE AND MANUETTA DEATEN ON THE PROPERTY OF THE

CONTROL SYSTEM ONLY

this was the

DECLASSIFIED

864114-77

4

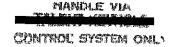
final report, "Research Study of the Monitoring Operations for the Regulatory Permits Program for the U.S. Army Corps of Engineers," is available for review by CAC members. A supplement entitled, "Investigation of the Use of Panoramic Photography for the Regulatory Permits Program." is also available. The supplement involved a Goodyear Aerospace evaluation of using a half-tone screened panoramic image for change detection. The image was judged to be of only "limited use," at best, because of the screen degradation. The studies indicate that CE could expect to realize "significant cost savings" if the imagery could be released unscreened to the contractor. One alternative is for the CE to wait for the release of the new Security Manual, with the expectation that Chapter 5 will permit the release of panoramic imagery that has not been screened. However, Dr. Baclawski agreed to review the Goodyear Aerospace reports, and to work directly with the CE rather than to wait for the eventual release of the Manual.

Colonel Maurice Kurtz (DMA-ETL) presented a briefing on the mission of the U.S. Army, Engineer Topographic Laboratory and described the facilities that are available to support agency mapping operations. ETL currently has a digital data

TON OF ORT

DECLASSIFIED

NY TREA DENEBAL MEGLASSIFICATION CREENT FROM DENEBAL MEGLASSIFICATION CREEN FROM CREEN THESE CREENTIES ON CREENTIES ON CREENTIES OF CREENTIES ON CREENTIES OF CREENTIES ON CRE



THE RESIDENCE

TM	*864114-77	
	A STATE OF THE PROPERTY OF THE	

5

edit system which is operational and is available for use	
by other agencies and contractors.	(b)(1) (b)(3)
	(b)(3)
He invited the civil agencies to communicate their	
application requirements to ETL because they could influence	
the direction that the system development should take.	
Colonel Kurtz extended an open invitation to any interested	
agencies to visit the ETL facility.	

8. Other Items

Legal Briefing

Dr. Baclawski stated that it is very difficult to get unanimity from the general counsels of the various Departments on legal issues that are related to classified systems. In order to avoid the problem, he has drafted guidelines regarding the use of classified imagery and these guidelines will be submitted to the National Security Council for review and approval, after which they will be presented to the Committee.

Security Update

On February 10, the Chairman, CAC, requested that the Chairman, COMIREX, review the requirement for a full-

IMI VEVILI

BY THAT
EXCHET FROM GENERAL DECLESSIFICATION
SCHEDULE OF EXCUSIVE DAYER 18662
EXCHEDULE OF EXCUSIVE DAYER 18662
EXCHEDULE OF EXCUSIVE DR.

CONTROL SYSTEM ONL

THE SELECTION T

ranger belage, while properties and we sufficiency of a late and a con-

1708 × 864114-77

6

field investigation (FFI) every five years since it is a significant increase in the level of investigation above the minimum requirements of Director of Central Intelligence Directive No. 1/14. On April 21, the Chairman, COMIREX, confirmed the requirement, and indicated that it was necessary to conduct the FFI every five years to insure the integrity of the system.

- Requirements for Mission 1213
 The major revisions to the original coverage requirements submitted for Mission 1213 included the deletion of some Mapping Camera requirements in Alaska, and the addition of some panoramic requirements in the midwestern United States in support of the SCS windbreak
- DoD routinely schedules a number of training missions for the U-2 and the SR-71 aircraft. They have expressed a willingness to provide aerial photography from the flights to other government agencies.

 Mr. Fordham agreed to contact DoD for additional information regarding the submission of requirements, and to report his findings to the CAC members.

EXEMPT FOR CENERAL DECLASSIFICATION CATEGORY 14 (2)
EXEMPTION CATEGORY 15 (2)
EXEMPTION CATEGORY CATEGOR

studies.

THE CHART

DECLASSIFIED

CONTRAL BYSTEM ON

AREAL-A-TEL-MARKER A PARAMETER TO PROPERTY OF THE

DECLASSIFIED

864114-77

(b)(1)(b)(3)

		,
		Į
		Ì

DMA Use of TA3/Pl at SMC

DMA-TC has expressed an interest in obtaining the use of the TA3/Pl stereocomparator, in Building E-1 during the third work shift from the fall of 1977 to June 1978. Although DMA-TC presently has their own mensuration capability and is scheduled to receive a TA3/P1 in late 1978, their current workload is in excess of the current capacity. The use of the TA3/Pl at Building E-1 would provide a solution to this production problem. The CAC expressed some reluctance over the entry of classified imagery of foreign areas in Building E-1.

y egig atternt declyfoleighfigh surince of executive descriptions such automoticately descapelized on.

CONTROL SYSTEM ONE

DECLASSIFIED

MANDILE VIA

TATE SHARMENTS

DECLASSIFIED



8

It was noted that the materials would be used and controlled by DoD personnel. A final decision will be made at a later date.

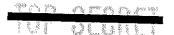
9. Next Meeting

The next Civil Applications Committee meeting is scheduled for September 22, 1977, at 0930 hours, Special Mapping Center.

nest are clear.

DECLASSIFIED

CENTROL SABLEM ONE.



Declassified on Oct 14, 2022 following review by multiple agencies.

Report of Meeting

Civil Applications Committee

18 = <u>192112-71</u>

Copy Law 13 marine.

Held at the Special Mapping Center, USGS, Reston, Virginia 0930-1145 Hours, November 1, 1977

320 1 8 W/T

ATTENDANCE

Members, Alternates and Observers

William A. Radlinski, Chairman

Roy E. Fordham, Executive Secretary

Harold L. Strickland, Agriculture

Wilmont N. Hess, Commerce

Theodore M. Albert, DOE

Albert C. Trakowski, EPA

James Morrison, NASA

Joseph A. Baclawski, COMIREX

Colonel Raymon Kazanjian, DMA

Region Razariji

1000.000

(b)(6) (b)(3)

(b)(3)

(b)(6)

Others

James Johnson, DMA

Robert Holmes, EPA

Clifton E. James, EPA

Ray Allison, FS

Frederick J. Doyle, GS

Malcolm J. Stephens, GS

Wilbur H. Eskite, NOAA

Cdr. James Collins, NOS

Lawrence Fritz, NOS

Page / 1012/1950s

DECLASSIFIED

Transfer St. VIII

一個出版 為學術的發展 人名马

THE THE CONTROL OF THE PROPERTY OF THE PROPERT



TS - 892112-77

Sun 1 13

1. Approval of Agenda

The proposed agenda was approved with the addition of the following items.

•

(b)(1)

(b)(3)

- Status of New Security Manual
- Status of Proper Use Statements
- Large Format Camera
- Approval of Report of Meeting, May 10, 1977
 The Report of Meeting on May 10 was approved as written.
- 3. Status of Legal Guidelines

Assistant General Council to the DCI, presented a briefing on the legal guidelines that are related to the acquisition and use of imagery from classified systems. He indicated that Executive Order 11905, United States Foreign Intelligence Activities, dated February 18, 1976, was the basic reference that provided the restrictions on collection and use of intelligence information (see attachment number one). This document is being revised but it is anticipated that the basic principles will remain unchanged.

The briefing identified the authorities that can approve the collection of satellite imagery of the United States as well as some of the restrictions related to these activities.

EXEMPTER DESIGNATION OF THE STATE OF T

DECLASSIFIED

Pagi 2 51 2 1

(b)(3)

(b)(6)



2 1000 13 1000 13

Collection

	Purpose of the Collection	Authority	
1.	Operational Tests	NRO	
2.	National Defense	DOD	
3.	Foreign Intelligence	DCI	
4,	Civil Applications	President (delegated to DCI)	

Restrictions


- Foreign intelligence agencies (CTA, NSA, and DTA) can not engage in physical surveillance directed against a United States person. It has been interpreted that this restriction does not apply to the use of satellite imagery because of the intermittent nature of the acquisition system.
- 2. Foreign intelligence agencies can not provide services, equipment, personnel or facilities to support law enforcement activities within the United States.


The members of the CAC have indicated that satellite information is not being used to support law enforcement activities.

4. National Policy Review

Fred Doyle presented a briefing on the historical and current events related to the development of a National Space Policy.










100 - 192112-17 000x 1 13 0 10 10 50

The response to PRM-23--Coherent National Space Policy was published, but the report did not contain a definitive "policy statement" or include any recommendations. A draft of a Presidential Directive Reflecting the Outcome of PRM-23 is being circulated for review by the Policy Review Committee. Of immediate concern is the reluctance on the part of the Policy Review Committee to include civilian agencies as members on future committees. It was suggested that the civil agency position could be expressed through Secretary Andrus and through OSTP. Agriculture and Commerce would also, of course, work through appropriate representatives on the Committee.

5. Status of High Altitude Photography Request

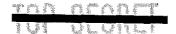
Roy Fordham briefed the CAC on the status of the civil requirements for high altitude photography that would be acquired from DOD training missions of SR-71 and U-2 aircraft. He explained that the request had been sumbitted to DMAHQ and subsequently forwarded to John Schadegg, Chairman, Imagery Collection and Requirements Staff (ICRS) because a majority of the requirements were for non-mapping applications. John Schadegg reported that the request was recorded at ICRS and was forwarded to Air Force Headquarters. A graphic of the thirty-four civil agency project areas was shown, and it was noted that the "seasonal window" for all but four of the areas had passed. The members agreed that the HAP system should be envisioned as a mechansim for obtaining

TOP TO STATE OF THE STATE OF TH



Page Louis Van

DECLASSIFIED



185-192112-11 4 5007 Land 13 cartos

coverage to supplement the classified materials, and that members of the CAC Working Group should be instructed to submit updated requirements on a continuing basis. Mr. Fordham agreed to contact the DOD operations personnel involved in the scheduling of the training missions to establish a procedure for entering civil agency coverage requirements on a regular basis.

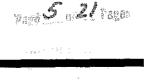
6. Working Group Report

Coverage requirements for Mission 1214 were submitted to the Committee for approval (attachment number two). Mr. Fordham explained that although the mission is not scheduled for launch until late next spring, the present version of the requirements had to be submitted by November 1 so that mission simulations could be run. It was noted that the present requirements file would be revised when information identifying usable coverage was obtained for Mission 1213. The Committee reviewed the individual agency submissions (accompained by verbal statements regarding the intended uses of the imagery) and a composite graphic of the requirements and priorities that had been established by the Working Group.

Mr. Fordham recommendated that, in view of the reported short; fall in area coverage from the current mission and the reduction in the number of missions to one per year, the Committee send a

THE THE TANK OF TH







188 - \$92112-77 5 L 13 147121

(b)(1)(b)(3)


memorandum to Chairman, COMIREX, requesting that the civ agencies be allocated more film on future missions. He also noted that the civil agencies had implemented the suggestion of the classified system operations personnel to submit "mono" requirements wherever possible to increase the "effective yield" of a given allocation of film. However, the indication is that the total mission coverage would fall short of the goal of 400,000 square nautical miles per year that was approved for the civilian agencies.

7.

AMAGEL A Mark Transplantation of the state of the s THE PARTY OF THE P

DECLASSIFIED

Page 6 of 21 Pages



118 - 192/12-77 6 8000 1 00 13 000000

Status of New Security Manual

The Chairman, CAC, asked Dr. Baclawski for a status report on the new Security Manual. Dr. Baclawski responded that the Manual was one of several items that had been forwarded to the new DCI for review. He also noted that a report on the historical development of non-military uses of classified imagery had been sent to the DCI for review. He added that in the final report the CIA had expanded the input from the CAC to include "other" non-military uses. He promised to provide a copy of the report as soon as it is published. (Note: Copy of the report was delivered to SMC on December 7, 1977.)

9. Status of Proper Use Statements

> There is an outstanding action for some members to submit a "Proper Use" statement before the CAC gives further consideration to and eventual approval of all the agency certification statements. Statements have not been received from Army - CE, DOE, and BLM. NASA is not considered a "user," and hence will not submit a statement.

10. Large Format Camera

> Fred Doyle presented a briefing on the status of the large format camera proposed for inclusion in the Space Shuttle payload. Funding for development and first-flight of the camera system has been approved by NASA. The Geological Survey has agreed to 6/3 6 v

TEL CHANGE OF ELECTIC PLANSINGS AND AREA

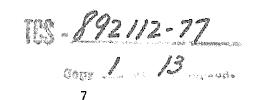




MANDLE WIR CONTROL SYSTEM OF C06888394

DECLASSIFIED






budget funds for "re-flights" of the camera system; however, the selection of a specific mission for first-flight or re-flight has not been made. NASA intends to submit a request to the GS to form a user group. As soon as that request is received, GS will ask the members of the Civil Applications Committee to designate representatives.

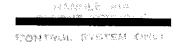
11. Next Meeting

The next Civil Applications Committee meeting is scheduled for February 21, 1978, at 0930 hours, Special Mapping Center.

THE COLOR OF THE STATE OF THE S







.UNCLASSIFIED

United States Foreign Intelligence Activities

Executive Order 11905. February 18, 1976

By virtue of the authority vested in me by the Constitution and statutes of the United States, including the National Security Act of 1947, as amended, and as President of the United States of America, it is hereby ordered as follows:

12-Number 8

d

UNCLASSIFIED

TABLE OF CONTENTS

Section	Description	[WGPD Page Number] 1
1. Purpose	الله الله الله الله الله الله الله الله	[235]

	DIRECTION OF INTELLIGENCE	
ZATIONS		[235]
(a) Nation	al Security Council	[235]
	ittes on Foreign Intelligence	
(c) Operat	ions Advisory Group	[236]
	or of Central Intelligence	
	HES AND DUTIES OF THE INTER	
Сомиим	ITY	[237]
(a) Senior	Official of Each Organization	of the
Intellig	ence Community	[237]
(b) Centra	l Intelligence Agency	[238]
(c) Depart	ment of State	[238]
(d) Depart	ment of the Treasury	[239]
(c) Depart	ment of Defense	[238]
(f) Energy	Research and Development	Adminis-
tration	م منا على يادة 140 مدار علت من عرب شاه منه منه ينت ينتم يسم بن ينت إما إما الماء مين ينهم ينهم شيد ينيم	[239]
(g) Federa	Bureau of Investigation	[239]
5. RESTRICTIONS	ON INTELLIGENCE ACTIVITIES	[240]
	FINTELLIGENCE ORGANIZATIONS	
7. SECRECY PROT	ECTION	[242]
	TA	

Section 1. Purpose. The purpose of this Order is to establish policies to improve the quality of intelligence needed for national security, to clarify the authority and responsibilities of the intelligence departments and agencies, and to establish effective oversight to assure compliance with law in the management and direction of intelligence agencies and departments of the national government.

Sec. 2. Definitions. For the purpose of this Order, unless otherwise indicated, the following terms shall have these meanings:

- (a) Intelligence means:
- (1) Foreign intelligence which means information, other than foreign counterintelligence, on the capabilities, intentions and activities of foreign powers, organizations or their agents; and
- (2) Foreign counterintelligence which means activities conducted to protect the United States and United States citizens from foreign espionage, sabotage, subversion, assassination or terrorism.
- (b) Intelligence Community refers to the following organizations:
 - (1) Central Intelligence Agency;
 - (2) National Security Agency:
 - (3) Defense Intelligence Agency;
- (4) Special offices within the Department of Defense for the collection of specialized intelligence through reconnaissance programs;
 - (5) Intelligence elements of the military services;
- (6) Intelligence element of the Federal Bureau of Investigation;

- (7) Intelligence element of the Department of State;
- (8) Intelligence element of the Department of the Treasury; and
- (9) Intelligence element of the Energy Research and Development Administration.
- (c) Special activities in support of national foreign policy objectives means activities, other than the collection and production of intelligence and related support functions, designed to further official United States programs and policies abroad which are planned and executed so that the role of the United States Government is not apparent or publicly acknowledged.
- (d) National Foreign Intelligence Program means the programs of the Central Intelligence Agency and the special offices within the Department of Defense for the collection of specialized intelligence through reconnaissance programs, the Consolidated Cryptologic Program, and those elements of the General Defense Intelligence Program and other programs of the departments and agencies, not including tactical intelligence, designated by the Committee on Foreign Intelligence as part of the Program.

SEG. 3. Control and Direction of National Intelligence Organizations.

- (a) National Security Council.
- (1) The National Security Council was established by the National Security Act of 1947 to advise the President with respect to the integration of domestic, foreign, and military policies relating to the national security. Statutory members of the National Security Council are the President, the Vice President, the Secretary of State, and the Secretary of Defense.
- (2) Among its responsibilities, the National Security Council shall provide guidance and direction to the development and formulation of national intelligence activities.
- (3) The National Security Council shall conduct a semi-annual review of intelligence policies and of ongoing special activities in support of national Foreign policy objectives. These reviews shall consider the needs of users of intelligence and the timeliness and quality of intelligence products and the continued appropriateness of special activities in support of national Foreign policy objectives. The National Security Council shall consult with the Secretary of the Treasury and such other users of intelligence as designated by the President as part of these reviews.
 - (h) Committee on Foreign Intelligence.
- (1) There is established the Committee on Foreign Intelligence (hereinafter referred to as the CFI), which shall be composed of the Director of Central Intelligence, hereinafter referred to as the DCI, who shall be the Chairman; the Deputy Secretary of Defense for Intelligence; and the Deputy Assistant to the President for National Security Affairs. The CFI shall report directly to the National Security Council.

^{*}Entror's Note: The page numbers of the above table of contents reflect page citations in the Weekly Compilation of Presidential Documents. The page numbers which they replace were references to pages in the original document.

- C06888394 CFI shall (i) control budget preparation and resource allocation for the National Foreign Intelligence Program.
 - (A The CFI shall, prior to submission to the Office of Management and Budget, review, and amend as it deems appropriate, the budget for the National Foreign Intelligence Program.
 - (B' The CFI shall also adopt rules governing the reprogramming of funds within this budget. Such rules may require that reprogrammings of certain types or amounts be given prior approval by the CFI.
 - (ii Establish policy priorities for the collection and production of national intelligence.
 - (iii) Establish policy for the management of the National Foreign Intelligence Program.
 - (iv' Provide guidance on the relationship between tactical and national intelligence; however, neither the DCI nor the CFI shall have responsibility for tactical intelligence.
 - (v) Provide continuing guidance to the Intelligence Community in order to ensure compliance with policy directions of the NSC.
 - (3) The CFI shall be supported by the Intelligence Community staff headed by the Deputy to the Director of Central Intelligence for the Intelligence Community.
 - (4) The CFI shall establish such subcommittees as it deems appropriate to ensure consultation with members of the Intelligence Community on policies and guidance issued by the CFI.
 - (5; Decisions of the CFI may be reviewed by the National Security Council upon appeal by the Director of Central Intelligence or any member of the National Security Council.
 - (c) The Operations Advisory Group.
 - (1) There is established the Operations Advisory Group (hereinafter referred to as the Operations Group), which shall be composed of the Assistant to the President for National Security Affairs; the Secretaries of State and Defense; the Chairman of the Joint Chiefs of Staff; and the Director of Central Intelligence. The Chairman shall be designated by the President. The Atterney General and the Director of the Office of Management and Eudget or their representatives, and others who may be designated by the President, shall attend all meetings as observers.
 - (2) The Operations Group shall (i) consider and develop a policy recommendation, including any dissents, for the President prior to his decision on each special activity in support of national fereign policy objectives.
 - (ii) Conduct periodic reviews of programs previously considered by the Operations Group.
 - (iii' Give approval for specific sensitive intelligence collection operations as designated by the Operations Group.

- (iv) Conduct periodic reviews of ongoing sensitive intelligence collection operations.
- (3) The Operations Group shall discharge the responsibilities assigned by subparagraphs (c)(2)(i) and (c) (2) (iii) of this section only after consideration in a formal meeting attended by all members and observers; or, in unusual circumstances when any member or observer is unavailable, when a designated representative of the member or observer attends.
- (4) The staff of the National Security Council shall provide support to the Operations Group.
 - (d) Director of Central Intelligence.
- (1) The Director of Central Intelligence, pursuant to the National Security Act of 1947, shall be responsible directly to the National Security Council and the President. He shall:
 - (i) Chair the CFI,
- (ii) Act as executive head of the CIA and Intelligence Community staff.
- (iii) Ensure the development and submission of a budget for the National Foreign Intelligence Program to the CFI.
- (iv) Act as the President's primary adviser on foreign intelligence and provide him and other officials in the Executive branch with foreign intelligence, including National Intelligence Estimates; develop national intelligence requirements and priorities; and supervise production and dissemination of national intelligence.
- (v) Ensure appropriate implementation of special activities in support of national foreign policy objectives.
- (vi) Establish procedures to ensure the propriety of requests, and responses thereto, from the White House Staff or other Executive departments and agencies to the Intelligence Community.
- (vii) Ensure that appropriate programs are developed which properly protect intelligence sources, methods and analytical procedures. His responsibility within the United States shall be limited to:
- (A) Protection by lawful means against disclosure by present or former employees of the Central Intelligence Agency or persons, or employees of persons or organizations, presently or formerly under contract with the Agency;
- (B) providing leadership, guidance and technical assistance to other government departments and agencies performing foreign intelligence activities; and
- (C) in cases involving serious or continuing security violations, recommending to the Attorney General that the case be referred to the Federal Bureau of Investigation for further investigation.
- (viii) Establish a vigorous program to downgrade and declassify foreign intelligence information as appropriate and consistent with Executive Order No. 11652.
- (ix) Ensure the existence of strong Inspector General capabilities in all elements of the Intelligence Community

and that each Inspector General submits quarterly to the Intelligence Oversight Board a report which sets forth any questionable activities in which that intelligence organization has engaged or is engaged.

- (x) Ensure the establishment, by the Intelligence Community, of common security standards for managing and handling foreign intelligence systems, information and products, and for granting access thereto.
- (xi) Act as the principal spokesman to the Congress for the Intelligence Community and facilitate the use of foreign intelligence products by Congress.
- (xii) Promote the development and maintenance by the Central Intelligence Agency of services of common concern to the Intelligence Community organizations, including multi-discipline analysis, national level intelligence products, and a national level current intelligence publication.
- (xiii) Establish uniform criteria for the identification, selection, and designation of relative priorities for the transmission of critical intelligence, and provide the Secretary of Defense with continuing guidance as to the communications requirements of the Intelligence Community for the transmission of such intelligence.
- (xiv) Establish such committees of collectors, producers and users of intelligence to assist in his conduct of his responsibilities as he deems appropriate.
- (xv) Consult with users and producers of intelligence, including the Departments of State, Treasury, and Defense, the military services, the Federal Bureau of Investigation, the Energy Research and Development Administration, and the Council of Economic Advisors, to ensure the timeliness, relevancy and quality of the intelligence product.
- (2) To assist the Director of Central Intelligence in the supervision and direction of the Intelligence Community, the position of Deputy to the Director of Central Intelligence for the Intelligence Community is hereby established (Committee on Foreign Intelligence).
- (3) To assist the Director of Central Intelligence in the supervision and direction of the Central Intelligence Agency, the Director of Central Intelligence shall, to the extent consistent with his statutory responsibilities, delegate the day-to-day operation of the Central Intelligence Agency to the Deputy Director of Central Intelligence (50 U.S.C. 403(a)).
- (4) To assist the DCI in the fulfillment of his responsibilities, the heads of all departments and agencies shall give him access to all information relevant to the foreign intelligence needs of the United States, Relevant information requested by the DCI shall be provided, and the DCI shall take appropriate steps to maintain its confidentiality.
- Sec. 4. Responsibilities and Duties of the Intelligence Community. Purpose. The rules of operation prescribed by this section of the Order relate to the activities of our foreign intelligence agencies. In some instances, detailed

. -

- implementation of this Executive order will be contained in classified documents because of the sensitivity of the Information and its relation to national security. All such classified instructions will be consistent with this Order. Unless otherwise specified within this section, its provisions apply to activities both inside and outside the United States, and all references to law are to applicable laws of the United States. Nothing in this section of this Order shall be construed to interfere with any law-enforcement responsibility of any department or agency.
- (a) Senior Officials of the Intelligence Community. The senior officials of the CIA, Departments of State, Treasury and Defense, ERDA and the FBI shall ensure that, in discharging the duties and responsibilities enumerated for their organizations which relate to foreign intelligence, they are responsive to the needs of the President, the National Security Council and other elements of the Government. In carrying out their duties and responsibilities, senior officials shall ensure that all policies and directives relating to intelligence activities are carried out in accordance with law and this Order, including Section 5, and shall:
- (1) Make appropriate use of the capabilities of the other elements of the Intelligence Community in order to achieve maximum efficiency.
- (2) Contribute in areas of his responsibility to the national intelligence products produced under auspices of the Director of Central Intelligence.
- (3) Establish internal policies and guidelines governing employee conduct and ensuring that such are made known to, and acknowledged by, each employee.
- (4) Provide for a strong and independent organization for identification and inspection of, and reporting on, unauthorized activity.
- (5) Report to the Attorney General that information which relates to detection or prevention of possible violations of law by any person, including an employee of the senior official's department or agency.
- (6) Furnish to the Director of Central Intelligence, the CFI, the Operations Group, the President's Foreign Intelligence Advisory Board, and the Intelligence Oversight Board all of the information required for the performance of their respective duties.
- (7) Participate, as appropriate, in the provision of services of common concern as directed by the Director of Central Intelligence and provide other departments and agencies with such mutual assistance as may be within his capabilities and as may be required in the interests of the Intelligence Community for reasons of economy, effectiveness, or operational necessity.
- (8) Protect intelligence and intelligence sources and methods within his department or agency, consistent with policies and guidance of the Director of Central Intelligence.
- (9) Conduct a continuing review of all classified material originating within his organization and promptly

declassifying such material consistent with Executive Order No. 11652, as amended.

- (10) Provide administrative and support functions required by his department or agency.
- (b) The Central Intelligence Agency. All duties and responsibilities of the Central Intelligence Agency shall be related to the foreign intelligence functions outlined below. As authorized by the National Security Act of 1947, as amended, the CIA Act of 1949, as amended, and other laws, regulations, and directives, the Central Intelligence Agency shall:
- (1) Produce and disseminate foreign intelligence relating to the national security, including foreign political, economic, scientific, technical, military, sociological, and geographic intelligence, to meet the needs of the President, the National Security Council, and other elements of the United States Government.
- (2) Develop and conduct programs to collect political, economic, scientific, technical, military, geographic, and sociological information, not otherwise obtainable, relating to foreign intelligence, in accordance with directives of the National Security Council.
- (3) Collect and produce intelligence on foreign aspects of international terrorist activities and traffic in narcotics.
- (4) Conduct foreign counterintelligence activities outside the United States and when in the United States in coordination with the FBI subject to the approval of the Attorney General.
- (5) Carry out such other special activities in support of national foreign policy objectives as may be directed by the President or the National Security Council and which are within the limits of applicable law.
- (6) Conduct, for the Intelligence Community, services of common concern as directed by the National Security Council, such as monitoring of foreign public radio and television broadcasts and foreign press services, collection of foreign intelligence information from cooperating sources in the United States, acquisition and translation of foreign publications and photographic interpretation.
- (7) Carry out or contract for research, development and procurement of technical systems and devices relating to the functions authorized in this subsection.
- (8) Protect the security of its installations, activities, information and personnel. In order to maintain this security, the CIA shall conduct such investigations of applicants, employees, and other persons with similar associations with the CIA as are necessary.
- (9) Conduct administrative, technical and support activities in the United States or abroad as may be necessary to perform the functions described in paragraphs (1) through (8) above, including procurement, maintenance and transport; communications and data processing; recruitment and training; the provision of personnel, financial and medical services; development of essential cover and proprietary arrangements; entering into contracts and

arrangements with appropriate private companies an institutions to provide classified or unclassified research analytical and developmental services and specialized expertise; and entering into similar arrangements with act demic institutions, provided GIA sponsorship is known to the appropriate senior officials of the academic institution and to senior project officials.

- (c) The Department of State. The Secretary of Stat shall:
- (1) Collect, overtly, foreign political, political-miltary, sociological, economic, scientific, technical and associated biographic information.
- (2) Produce and disseminate foreign intelligence relating to United States foreign policy as required for the execution of his responsibilities and in support of policy makers involved in foreign relations within the United States Government.
- (3) Disseminate within the United States Government as appropriate, reports received from United States dip lomatic missions abroad.
- (4) Coordinate with the Director of Central Intelligence to ensure that United States intelligence activitie and programs are useful for and consistent with United States foreign policy.
- (5) Transmit reporting requirements of the Intelligence Community to our Chiefs of Missions abroad and provide guidance for their collection effort.
- (6) Contribute to the Intelligence Community guidance for its collection of intelligence based on the needs of those responsible for foreign policy decisions.
- (7) Support Chiefs of Missions in discharging their responsibilities to direct and coordinate the activities of all elements of their missions.
- (d) The Department of the Treasury. The Secretary of the Treasury shall:
- (1) Collect, overtly, foreign financial and monetary information.
- (2) Participate with the Department of State in the overt collection of general foreign economic information.
- (3) Produce that intelligence required for the execution of the Secretary's interdepartmental responsibilities and the mission of the Department of the Treasury.
- (4) Contribute intelligence and guidance required for the development of national intelligence.
- (5) Disseminate within the United States Government, as appropriate, foreign intelligence information acquired.
 - (c) Department of Defense.
 - (1) The Secretary of Defense shall:
- (i) Collect foreign military intelligence information as well as military-related foreign intelligence information, including scientific, technical, political and economic information as required for the execution of his responsibilities.
- (ii) Produce and disseminate, as appropriate, intelligence emphasizing foreign military capabilities and in-

tentions and scientific, technical and economic developments pertinent to his responsibilities.

- (iii) Conduct such programs and missions necessary to fulfill national intelligence requirements as determined by the CFI.
- (iv) Direct, fund and operate the National Security Agency, and national, defense and military intelligence and reconnaissance entities as required.
- (v) Conduct, as the executive agent of the United States Government, signals intelligence activities and communications security, except as otherwise approved by the CFI.
- (vi) Provide for the timely transmission of critical intelligence, as defined by the Director of Central Intelligence, within the United States Government.
- (2) In carrying out these assigned responsibilities, the Secretary of Defense is authorized to utilize the following:
- (i) The Defense Intelligence Agency (whose functions, authorities and responsibilities are currently publicly assigned by Department of Defense Directive No. 5105.21) to:
- (A) Produce or provide military intelligence for the . Secretary of Defense, the Joint Chiefs of Staff, other Defense components, and, as appropriate, non-Defense agencies.
- (B) Coordinate all Department of Defense intelligence collection requirements and manage the Defense Attachesystem.
- (C) Establish substantive intelligence priority goals and objectives for the Department of Defense and provide guidance on substantive intelligence matters to all major Defense intelligence activities.
- (D) Review and maintain cognizance over all plans, policies and procedures for noncryptologic intelligence functions of the Department of Defense.
- (E) Provide intelligence staff support as directed by the Joint Chiefs of Staff.
- (ii) The National Security Agency, whose functions, authorities and responsibilities shall include:
- (A) Establishment and operation of an effective unified organization for the signals intelligence activities of the United States Government, except for certain operations which are normally exercised through appropriate elements of the military command structure, or by the CIA.
- (B) Exercise control over signals intelligence collection and processing activities of the Government, delegating to an appropriate agent specified resources for such periods and tasks as required for the direct support of military commanders.
- (C) Collection, processing and dissemination of signals intelligence in accordance with objectives, requirements, and priorities established by the Director of Central Intelligence.
- (D) Dissemination of signals intelligence to all authorized elements of the Government, including the Armed Services, as requested.

- (E) Serving under the Secretary of Defense as the central communications security authority of the United States Government.
- '(F) Conduct of research and development to meet the needs of the United States for signals intelligence and communications security.
- (iii) Special offices for the collection of specialized intelligence through reconnaissance programs, whose functions, authorities, and responsibilities shall include:
- (A) Carrying out consolidated programs for reconnaissance.
- (B) Assigning responsibility to the various departments and agencies of the Government, according to their capabilities, for the research, development, procurement, operations and control of designated means of collection.
- (iv) Such other offices within the Department of Defense as shall be deemed appropriate for conduct of the intelligence missions and responsibilities assigned to the Secretary of Defense.
- (f) Energy Research and Development Administration. The Administrator of the Energy Research and Development Administration shall:
- (1) Produce intelligence required for the execution of his responsibilities and the mission of the Energy Research and Development Administration, hereinafter referred to as ERDA, including the area of nuclear and atomic energy.
- (2) Disseminate such intelligence and provide technical and analytical expertise to other Intelligence Community organizations and be responsive to the guidance of the Director of Central Intelligence and the Committee on Foreign Intelligence.
- (3) Participate with other Intelligence Community agencies and departments in formulating collection requirements where its special technical expertise can contribute to such collection requirements.
- (g) The Federal Bureau of Investigation. Under the supervision of the Attorney General and pursuant to such regulations as the Attorney General may establish, the Director of the FBI shall:
- (1) Detect and prevent espionage, sabotage, subversion, and other unlawful activities by or on behalf of foreign powers through such lawful counterintelligence operations within the United States, including electronic surveillance, as are necessary or useful for such purposes.
- (2) Conduct within the United States and its territories, when requested by officials of the Intelligence Community designated by the President, those lawful activities, including electronic surveillance, authorized by the President and specifically approved by the Astorney General, to be undertaken in support of foreign intelligence collection requirements of other intelligence agencies.
- (3) Collect foreign intelligence by Jawful means within the United States and its territories when requested

C068883941s of the Intelligence Community designated by

- (4) Disseminate, as appropriate, foreign intelligence and counterintelligence information which it acquires to appropriate Federal agencies, State and local law enforcement agencies and cooperating foreign governments.
 - (5) Carry out or contract for research, development and procurement of technical systems and devices relating to the functions authorized above.
 - SEC. 5. Restrictions on Intelligence Activities. Information about the capabilities, intentions and activities of other governments is essential to informed decision-making in the field of national defense and foreign relations. The measures employed to acquire such information should be responsive to the legitimate needs of our Government and must be conducted in a manner which preserves and respects our established concepts of privacy and our civil liberties.

Recent events have clearly indicated the desirability of government-wide direction which will ensure a proper balancing of these interests. This section of this Order does not authorize any activity not previously authorized and does not provide exemption from any restrictions otherwise applicable. Unless otherwise specified, the provisions of this section apply to activities both inside and outside the United States. References to law are to applicable laws of the United States.

- (a) Definitions. As used in this section of this Order, the following terms shall have the meanings ascribed to them below:
- (1) "Collection" means any one or more of the gathering, analysis, dissemination or storage of non-publicly available information without the informed express consent of the subject of the information.
- (2) "Counterintelligence" means information concerning the protection of foreign intelligence or of national security information and its collection from detection or disclosure.
- (3) "Electronic surveillance" means acquisition of a non-public communication by electronic means, without the consent of a person who is a party to, or, in the case of a non-electronic communication, visibly present at, the communication,
- (4) "Employee" means a person employed by, assigned or detailed to, or acting for a United States foreign intelligence agency.
- (5) "Foreign intelligence" means information concerning the capabilities, intentions and activities of any foreign power, or of any non-United States person, whether within or outside the United States, or concerning areas outside the United States.
- (6) "Foreign intelligence agency" means the Central Intelligence Agency, National Security Agency, and Defense Intelligence Agency; and further includes any other department or agency of the United States Government

or component thereof while it is engaged in the concerion of foreign intelligence or counterintelligence, but shall not include any such department; agency or component thereof to the extent that it is engaged in its authorized civil or criminal law enforcement functions; nor shall it include in any case the Federal Bureau of Investigation.

- (7) "National security information" has the meaning ascribed to it in Executive Order No. 11652, as amended.
- (8) "Physical surveillance" means continuing visual observation by any means; or acquisition of a non-public communication by a person not a party thereto or visibly present thereat through any means which does not involve electronic surveillance.
- (9) "United States person" means United States citizens, aliens admitted to the United States for permanent residence and corporations or other organizations incorporated or organized in the United States.
- (b) Restrictions on Collection. Foreign intelligence agencies shall not engage in any of the following activities:
- (1) Physical surveillance directed against a United States person, unless it is a lawful surveillance conducted pursuant to procedures approved by the head of the foreign intelligence agency and directed against any of the following:
- (i) A present or former employee of such agency, its present or former contractors or their present or former employees, for the purpose of protecting foreign intelligence or counterintelligence sources or methods or national security information from unauthorized disclosure; or
- (ii) a United States person, who is in contact with either such a present or former contractor or employee or with a non-United States person who is the subject of a foreign intelligence or counterintelligence inquiry, but only to the extent necessary to identify such United States person; or
- (iii) a United States person outside the United States who is reasonably believed to be acting on behalf of a foreign power or engaging in international terrorist or narcotics activities or activities threatening the national security.
- (2) Electronic surveillance to intercept a communication which is made from, or is intended by the sender to be received in, the United States, or directed against United States persons abroad, except lawful electronic surveillance under procedures approved by the Attorney General; provided, that the Central Intelligence Agency shall not perform electronic surveillance within the United States, except for the purpose of testing equipment under procedures approved by the Attorney General consistent with law.
- (3) Unconsented physical searches within the United States; or unconsented physical searches directed against United States persons abroad, except lawful searches under procedures approved by the Attorney General.

- (4) Opening of mail or examination of envelopes of mail in United States postal channels except in accordance with applicable statutes and regulations.
- (5) Examination of Federal tax returns or tax information except in accordance with applicable statutes and regulations.
- (6) Infiltration or undisclosed participation within the United States in any organization for the purpose of reporting on or influencing its activities or members; except such infiltration or participation with respect to an organization composed primarily of non-United States persons which is reasonably believed to be acting on behalf of a foreign power.
- (7) Collection of information, however acquired, concerning the domestic activities of United States persons except:
- (i) Information concerning corporations or other commercial organizations which constitutes foreign intelligence or counterintelligence.
- (ii) Information concerning present or former employees, present or former contractors or their present or former employees, or applicants for any such employment or contracting, necessary to protect foreign intelligence or counterintelligence sources or methods or national security information from unauthorized disclosure; and the identity of persons in contact with the foregoing or with a non-United States person who is the subject of a foreign intelligence or counterintelligence inquiry.
- (iii) Information concerning persons who are reasonably believed to be potential sources or contacts, but only for the purpose of determining the suitability or credibility of such persons.
- (iv) Foreign intelligence or counterintelligence gathered abroad or from electronic surveillance conducted in compliance with Section 5(b)(2); or foreign intelligence acquired from cooperating sources in the United States.
- (v) Information about a United States person who is reasonably believed to be acting on behalf of a foreign power or engaging in international terrorist or narcotics activities.
- (vi) Information concerning persons or activities that pose a clear threat to foreign intelligence agency facilities or personnel, provided, that such information is retained only by the foreign intelligence agency threatened and that proper coordination with the Federal Bureau of Investigation is accomplished.
- (c) Dissemination and Storage. Nothing in this section of this Order shall prohibit:
- (1) Lawful dissemination to the appropriate law enforcement agencies of incidentally gathered information indicating involvement in activities which may be in violation of law.
- (2) Storage of information required by law to be retained.

- (3) Dissemination to foreign intelligence agencies of information of the subject matter types listed in Section 5(b)(7).
- (d) Restrictions on Experimentation. Foreign intelligence agencies shall not engage in experimentation with drugs on human subjects, except with the informed consent, in writing and witnessed by a disinterested third party, of each such human subject and in accordance with the guidelines issued by the National Commission for the Protection of Human Subjects for Biomedical and Behavioral Research.
 - (c) Assistance to Law Enforcement Authorities.
- (1) No foreign intelligence agency shall, except as expressly authorized by law (i) provide services, equipment, personnel or facilities to the Law Enforcement Assistance Administration or to State or local police organizations of the United States or (ii) participate in or fund any law enforcement activity within the United States.
- (2) These prohibitions shall not, however, preclude:
 (i) cooperation between a foreign intelligence agency and appropriate law enforcement agencies for the purpose of protecting the personnel and facilities of the foreign intelligence agency or preventing espionage or other criminal activity related to foreign intelligence or counterintelligence or (ii) provision of specialized equipment or technical knowledge for use by any other Federal department or agency.
- (f) Assignment of Personnel. An employee of a foreign intelligence agency detailed elsewhere within the Federal Government shall be responsible to the host agency and shall not report to such employee's parent agency on the affairs of the host agency, except as may be directed by the latter. The head of the host agency, and any successor, shall be informed of the detailee's association with the parent agency.
- (g) Prohibition of Assassination. No employee of the United States Government shall engage in, or conspire to engage in, political assassination.
 - (h) Implementation.
- (1) This section of this Order shall be effective on March 1, 1976. Each department and agency affected by this section of this Order shall promptly issue internal directives to implement this section with respect to its foreign intelligence and counterintelligence operations.
- (2) The Attorney General shall, within ninety days of the effective date of this section of this Order, issue guidelines relating to activities of the Federal Bureau of Investigation in the areas of foreign intelligence and counterintelligence.
 - Sec. 6. Oversight of Intelligence Organizations.
- (a) There is hereby established an Intelligence Oversight Board, hereinafter referred to as the Oversight Board.
- (1) The Oversight Board shall have three members who shall be appointed by the President and who shall be from outside the Government and be qualified on the basis of ability, knowledge, diversity of background and

C06888394
The members of the Oversight Board may also serve on the President's Foreign Intelligence Advisory Board 'Executive Order No. 11460 of March 20, 1969). No member of the Oversight Board shall have any personal contractual relationship with any agency or department of the Intelligence Community.

(2) One member of the Oversight Board shall be designated by the President as its Chairman.

(3) The Oversight Board shall:

. (i) Receive and consider reports by Inspectors General and General Counsels of the Intelligence Community concerning activities that raise questions of legality or propriety.

(ii) Review periodically the practices and procedures of the Inspectors General and General Counsels of the Intelligence Community designed to discover and report to the Oversight Board activities that ruise questions of legality or propriety.

(iii Review periodically with each member of the Intelligence Community their internal guidelines to ensure

their adequacy.

(iv Report periodically, at least quarterly, to the Attorney General and the President on its findings.

- (v) Report in a timely manner to the Attorney General and to the President any activities that ruise serious questions about legality.
- (vi Report in a timely manner to the President any activities that raise serious questions about propriety.
- (b Inspectors General and General Counsels within the Intelligence Community shall:
- (1) Transmit to the Oversight Board reports of any activities that come to their attention that raise questions of legality or propriety.

(2 Report periodically, at least quarterly, to the Oversight Board on its findings concerning questionable activ-

ilies, i any,

- (3 Provide to the Oversight Board all information requested about activities within their respective departments or agencies.
- (4 Report to the Oversight Board any occasion on which they were directed not to report any activity to the Oversight Board by their agency or department heads.
- (5) Formulate practices and procedures designed to discover and report to the Oversight Board activities that raise questions of legality or propriety.
- (c) Heads of intelligence agencies or departments shall:
- (1) Report periodically to the Oversight Board on any activities of their organizations that raise questions of legality or propriety.
- (2) Instruct their employees to cooperate fully with the Oversight Board.
- (3) Ensure that Inspectors General and General Counsels of their agencies have access to any information necessary to perform their duties assigned by paragraph (4, of this section.

(d) The Attorney General shall:

(1) Receive and consider reports from the Oversight Board.

(2) Report periodically, at least quarterly, to the President with respect to activities of the Intelligence Community, if any, which raise questions of legality.

(e) The Oversight Board shall receive staff support. No person who serves on the staff of the Oversight Board shall have any contractual or employment relationship with any department or agency in the Intelligence Community.

(f) The President's Foreign Intelligence Advisory Board established by Executive Order No. 11460 of March 20, 1969, remains in effect.

SEC. 7. Secrecy Protection.

- (a) In order to improve the protection of sources and methods of intelligence, all members of the Executive branch and its contractors given access to information containing sources or methods of intelligence shall, as a condition of obtaining access, sign an agreement that they will not disclose that information to persons not authorized to receive it.
- (b) In the event of any unauthorized disclosure of information concerning sources or methods of intelligence, the names of any persons found to have made unauthorized disclosure shall be forwarded (1) to the head of applicable departments or agencies for appropriate disciplinary action; and (2) to the Attorney General for appropriate legal action.

(c) In the event of any threatened unauthorized disclosure of information concerning sources or methods of intelligence by a person who has agreed not to make such disclosure, the details of the threatened disclosure shall be transmitted to the Attorney General for appropriate legal action, including the seeking of a judicial order to prevent such disclosure.

(d) In further pursuit of the need to provide protection for other significant areas of intelligence, the Director of Central Intelligence is authorized to promulgate rules and regulations to expand the scope of agreements secured from those persons who, as an aspect of their relationship with the United States Government, have access to classified intelligence material.

SEC. 8. Enabling Data.

- (a) The Committee on Foreign Intelligence and the Director of Central Intelligence shall provide for detailed implementation of this Order by issuing appropriate directives.
- (b) All existing National Security Council and Director of Central Intelligence directives shall be amended to be consistent with this Order within ninety days of its effective date.
- (c) This Order shall supersede the Presidential Memorandum of November 5, 1971, on the "Organization and Management of the U.S. Foreign Intelligence Community."

PRESIDENTIAL DOCUMEN

IMCLASSIFIED

(d) Heads of departments and agencies within the Intelligence Community shall issue supplementary directives to their organizations consistent with this Order within ninety days of its effective date.

(e) This Order will be implemented within current manning authorizations of the Intelligence Community. To this end, the Director of the Office of Management and Budget will facilitate the required realignment of personnel positions. The Director of the Office of Management and Budget will also assist in the allocation of appropriate facilities.

GERALD R. FORD

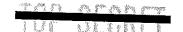
The White House, February 18, 1976.

[Filed with the Office of the Federal Register, 12:35 p.m., February 18, 1976]

NOTE: For the President's remarks at his news conference of February 17, 1976, announcing plans for a reorganization of the intelligence community, see page 227 of this issue.

Attachment 2

DECLASSIFIED



Civil Agency Collection Requirements

The civil agency requirements for panoramic photocoverage were submitted by Environmental Protection Agency (EPA), Forest Service (FS), National Ocean Survey (NOS), Soil Conservation Service (SCS), and the Geological Survey (GS). The following graphics, at a scale of approximately 1:20,000,000, identify project areas in the conterminous United States as requested by the individual agencies.

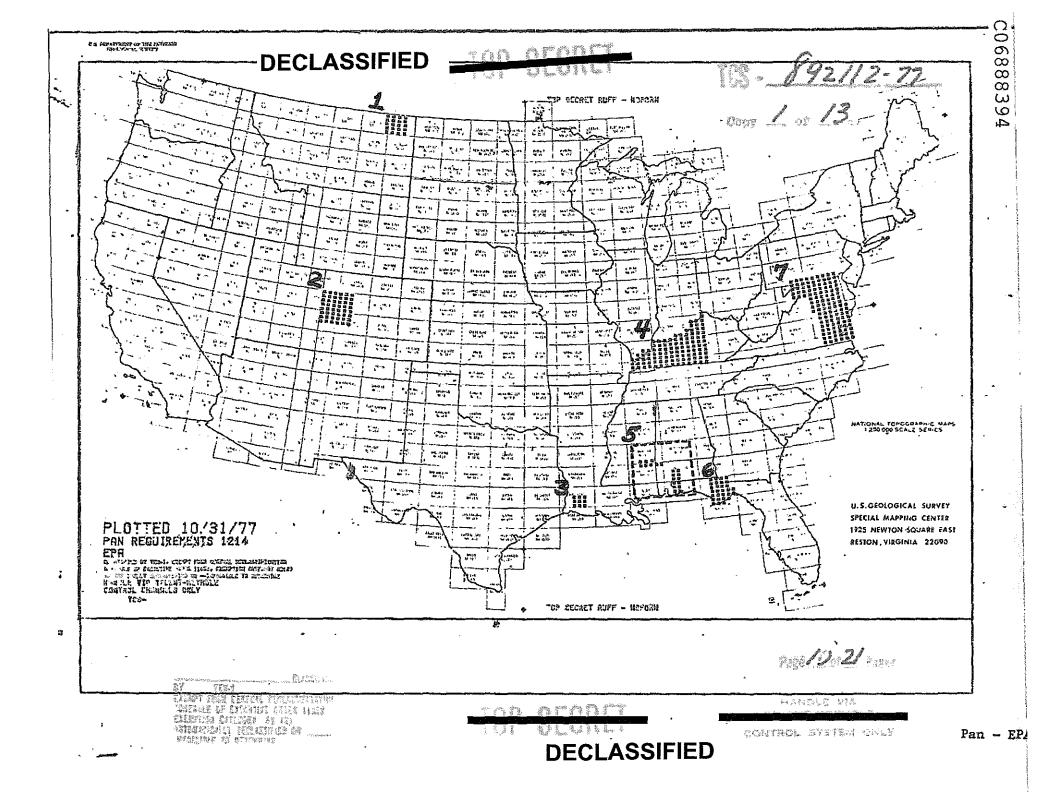
The agency requirements for both panoramic and mapping camera system coverage in Alaska are the same as for Mission 1213, and copies are not included with these Minutes.

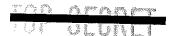
7.21

TABLE IN THE STATE OF THE STATE



CONTROL SYSTEM GREY





1 September 1 2 - 22 com Los Booples.

Environmental Protection Agency (EPA)

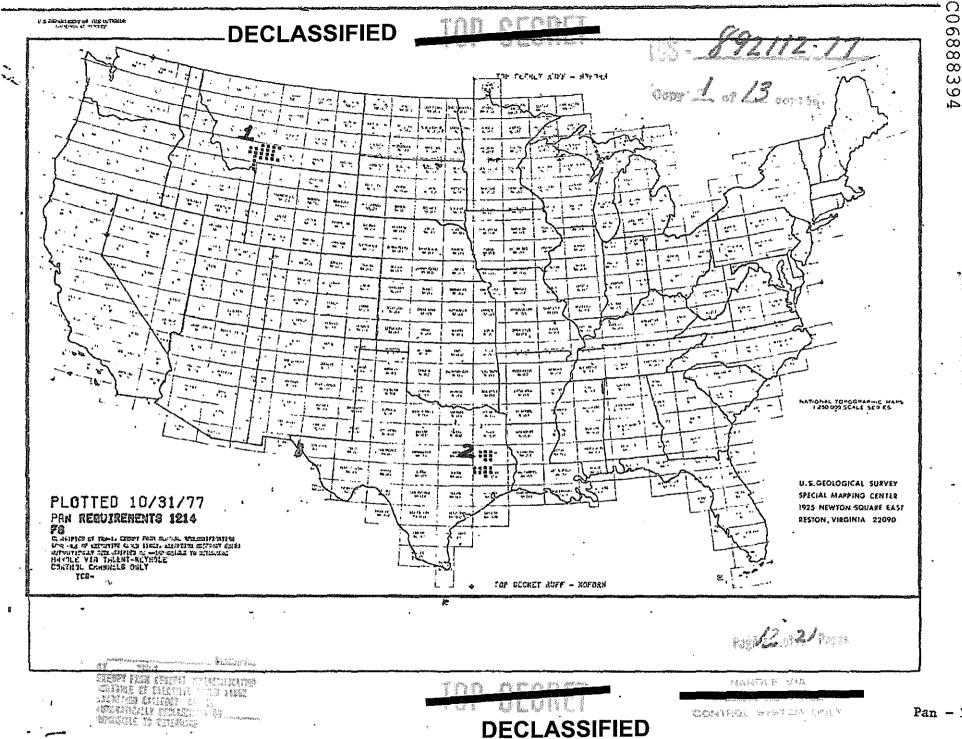
The EPA will utilize the requested imagery in support of on-going environmental monitoring projects.

<u>Area</u>	Application
1-3	To develop base-line data from which to
	measure the impact of land-use on the
	local ecology.
4	To support the strip mine inventory program already underway in the Kentucky region.
5	To support oil field analysis and management.
6	To support an on-going study of the impact
	of land-use on water quality.
7	To support a study of the Chesapeake Drainage
	Basin for use in designing a program for
	monitoring pollution sources.

TOP TOP LEAVE OF CONTRACTOR CONTR

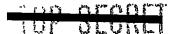
MAKOLE VIA MONTHUL SYLVER APPLY

Page L. For 21 Day on



E

Pan - FS




13 - 192112-77

tiony 1 or 13 coens

Forest Service (FS)


The coverage requested by the Forest Service will be utilized to support both research and operational projects.

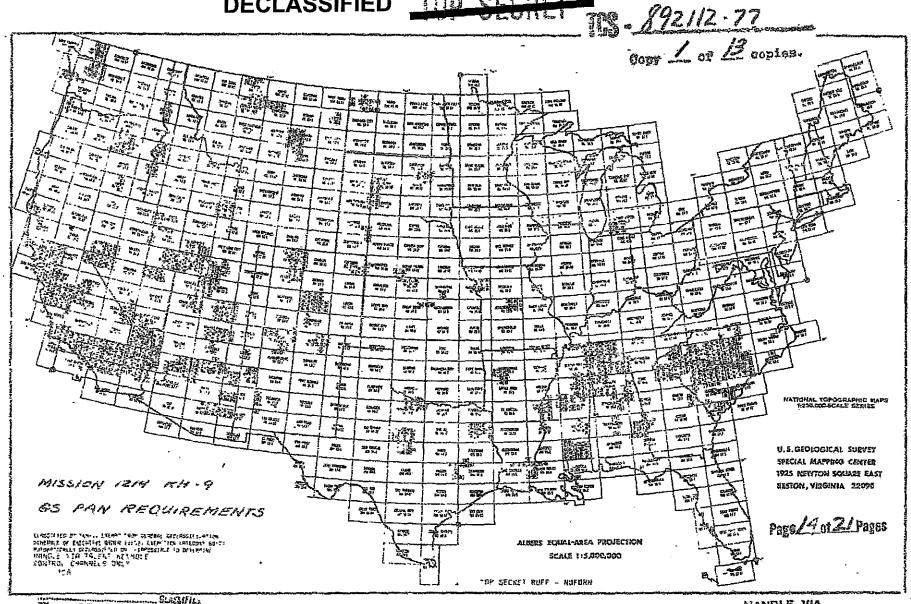
Area	<u>Application</u>
1	To support effort to develop methods to
	inventory and assess harvestability of
	standing dead timber.
2	FS-Region 8 National Forest map revision.











TEB-1 ESCRIPT THEN GENERAL DECLASSIFICATION SCHEWILE OF LICCOURSE DETER PLESS EXCEPTION CHECOMY ES (3) ARTORINICALLY CET SSSIFIED BY INFORMATION OF THE PROPERTY OF

DECLASSIFIED

HANDLE VIA

CONTROL SYSTEM ONLY

C06888394

DECLASSIFIED



192112. 99 January


floor 1 of 13 oction.

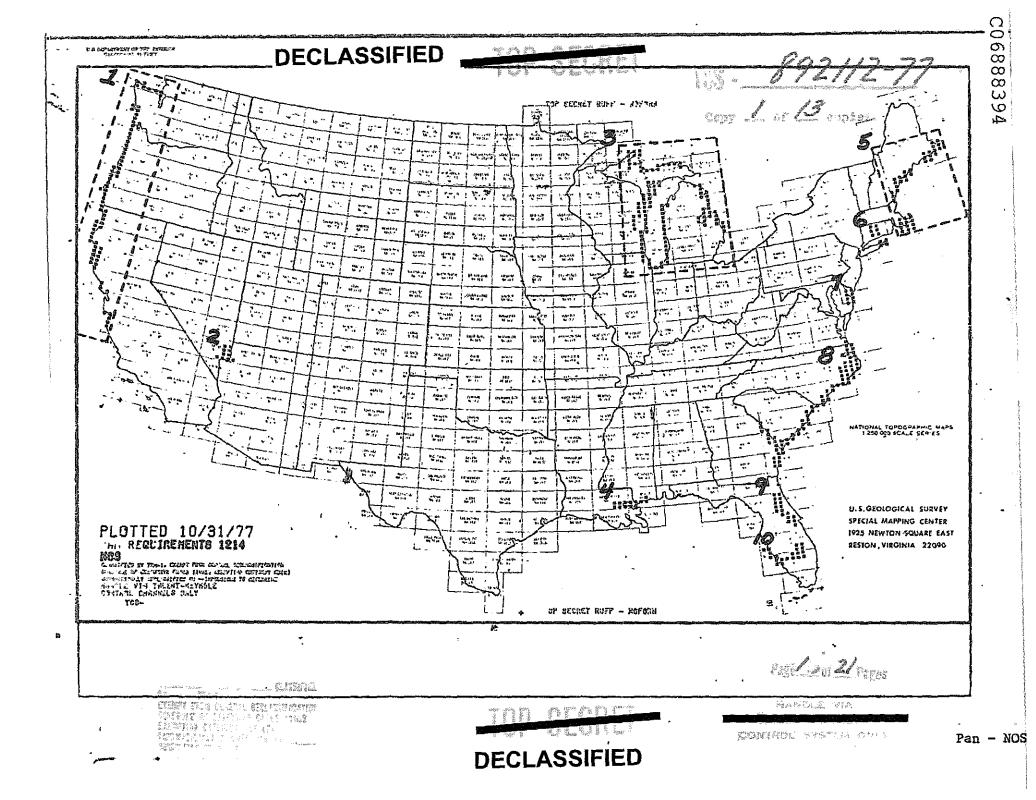
Geological Survey (GS)

The GS will utilize the acquired coverage as the primary compilation source for the planimetric revision of 1:24,000-scale and 1:250,000-scale topographic maps, the planimetric update of 1:100,000-scale maps, and the delineation of land-cover and/or land-use data.



で元/5m2/pages





C06888394 DECLASSIFIED

192112-77 Dec La 13

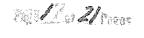
National Ocean Survey (NOS)


The coverage requested by NOS will be utilized in the revision of aeronautical and nautical charts. Revisions on aeronautical charts are limited to changes on the planimetric base. Revisions on nautical charts include piers, marinas, roads, landmark features and selected nautical aids.

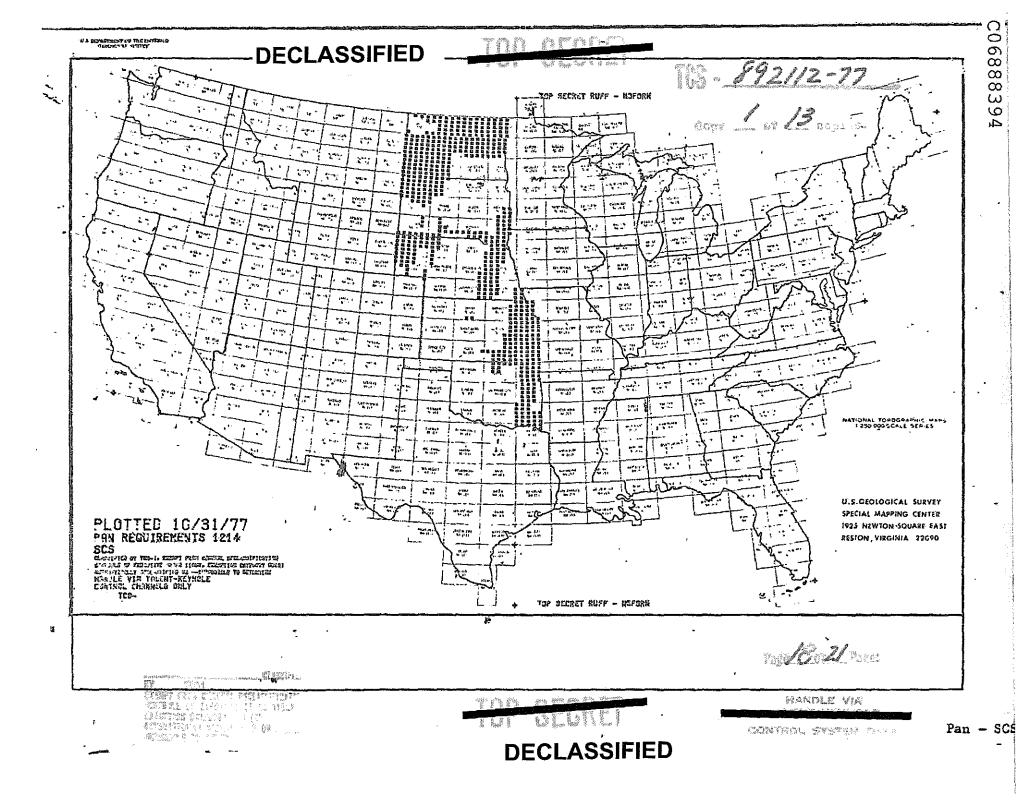
Area	Application
1, 5, 9	Nautical Chart revision
3, 4, 6, 7, 8, 10	Aeronautical and Nautical Chart revision
2	Aeronautical Chart revision





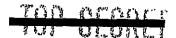






C06888394

DECLASSIFIED



165 - 192112 - 72 margan

Copy 1 of 15 copies.


Soil Conservation Service (SCS)

The SCS will utilize the panoramic imagery in these areas to determine changes occurring in the distribution and extent of tree stands making up the "Windbreak and Shelter Belt" of the midwest and plains States. Information on the pattern of tree stand removal, quantity of trees removed, reasons for removal, and whether or not the stands are being replanted is required for this study.

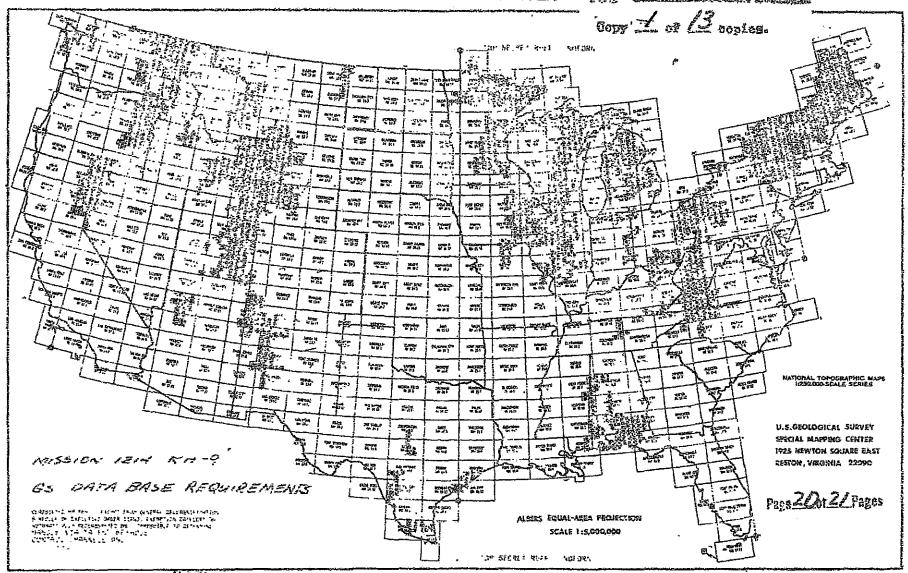
EF V. 14
CARRET FROM PRO THE SECURIOR OF SECURIOR SECURIO



Page/Zul21 Pages



718 - <u>[12112-77</u>



BY TEST OF THE CENTRE OF THE C

TOP OFFICE

DECLASSIFIED

MANDLE VIA

CONTROL SYSTEM ONLY

C06888394

DECLASSIFIED



13 = \$92112-72 in section of the sec

Data Base

The FMTF recommendation that there be a complete panoramic image data base for the conterminous United States requires acquisition of an additional 384,000 square nautical miles of "unique" coverage.

W MAR THE STATE OF THE STATE OF

TAN DECEMBER

DECLASSIFIED

10 2 Av 21 Daves

NAME OF STREET

DECLASSIFIED TOP SECRET

Declassified on Oct 14, 2022 following review by multiple agencies.

Report of Meeting

The state of the s

JUL 20 1978

Lynn grant Control

Civil Applications Committee

Held at the Special Mapping Center, USGS-Reston, Virginia 1330-1440 Hours, June 20, 1978

ATTENDANCE

Members, Alternates and Observers

William A. Radlinski, Chairman

Roy E. Fordham, Executive Secretary

Harold L. Strickland, Agriculture

John W. Jarman, Army-CE

Wilbur H. Eskite, Commerce

Theodore M. Albert, Energy

H. Matthew Bills, EPA

Myron W. Krueger, NASA

Joseph A. Baclawski, COMIREX

Mark Macomber, DMA

Charles Murphy, NRO

Others

Walt Boge, Army/ETL

Robert Holmes, EPA

Clifton E. James, EPA

Frederick J. Doyle, GS

Malcolm J. Stephens, GS

Richard Gilbert, SCS

118 - 864175-78



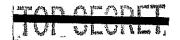
THE THE STREET STREET SHARMS
STEPPING CALLERY OF (2)
LEFORMSTREET RELATION OF LANGUAGE
STEPPING CALLERY OF (2)
LEFORMSTREET RELATIONS OF (2)
LEFORMSTREET RELATIONS
SPECIAL TO STREET

[] **[] [3**]

FOR 1 10 10 11 11

CONTROL SYSTEM ONLY





864175-78

1. Approval of Agenda

The agenda was approved with the addition of the following item that was added by Agriculture.

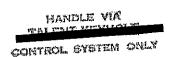
- o Requirements vs. Coverage a Program Problem
- Approval of Report of Meeting of April 13, 1978
 The report of the meeting on April 13 was approved as written.
- 3. Presidential Directive/NSC-37

The directive on National Space Policy was signed by the President on May 11, 1978. It establishes national policies which will guide the conduct of United States activities in and related to the space programs and activities of the intelligence, military and civil agencies. The Committee reviewed the sections of the directive that presented the basic principles, security policies, civil programs and mechanisms for coordinating space policy (see enclosures).

4. Unfinished Business

The following is a summary of the action items from the meeting on April 13.

• Letter to Frank Press reference future CAC role. A letter was delivered to Frank Press on June 19 from the Chairman. It recommended that there is a continuing need for a CAC and that it be reestablished as a subcommittee of the Space Policy Committee. No reply has been received as of July 18.



2 1/0 Pages

THE THE CATEFAIL BECLASSIFICATION OF CALEFORNIA CATEFAILA CATEFAILA OF CATEFAILA OF CALEFORNIA OF CA





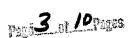
2

Determine if CAC comments should be prepared on the HERM Study. The Chairman contacted Frank Press' office in connection with this action and was told that no comments were required at this time.

- Letter to COMIREX Request for panoramic photography in Antarctica. A letter was transmitted to COMIREX on May 10 to request approval for the collection of panoramic imagery from the KH-9 camera systems in Antarctica. With the reduction of KH-9 missions to one per year, there is very little hope of acquiring adequate coverage of Antarctica with only the Mapping Camera System. (Note: This request was approved by COMIREX.)
- Update requirements for High-Altitude Photography.
 In coordinating these requirements with DMA and USAF,
 it was determined that the USAF would acquire highaltitude photography on a reimbursable basis.
 Mr. Fordham will relate this information to the CAC
 Working Group members and coordinate any actions to
 establish a reimbursable program between the individual
 civil agency and USAF.

CONTROL SYSTEM ONLY





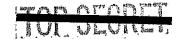
DECLASSIFIED

ON THE TO RETERNATE ON THE STATE OF THE STAT

C06888410

(b)(1) (b)(3)

Page Denied

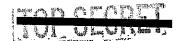




4

through the Chairman (or Executive Secretary) of CAC directly to the Chairman of the COMIREX Imagery Requirements Collection Subcommittee."

				(t
				(6)(2)
				(b)(3)
				ģ£#
1 1 2 2 2 2 2 2 3 4 4 B	New Prices Sent H & Wood in	4	COMPANS RESTRICT	T. Belleauspraafiab 1728 Godeg (1882
		I ASSIFIED	Para Principal Control of the Contro	Page 5 of 1/Pages Controller Vision Controller V



	" 864125-78
--	-------------

(b)(1)(b)(3)

5. Other Items

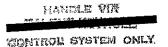
Mr. Strickland reviewed the status of the SCS - Windbreaks Project in the Great Plains area. He noted that complete coverage of the area with panoramic photography had not been accomplished even though the requirement area had been submitted a year ago (in time for two KH-9 missions). For planning and management purposes, Agriculture would like to receive an assessment of the chance to acquire coverage in an area at the time the requirement is submitted. An adverse assessment would then allow them to consider other acquisition systems. Mr. Fordham presented a general explanation on mission simulations, priorities, weighting of requirement areas, weather, film allocation, etc., that determine the amount and distribution of coverage that is collected on each mission. The CAC Working Group will discuss this in more detail at their next meeting.

6. Next Meeting

The next CAC meeting is scheduled for September 26, 1978, at 0930 hours, Special Mapping Center.


Enclosures 4







TABLESTICE OFFICE HAND





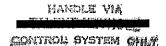
PRESIDENTIAL DIRECTIVE/NSC-37

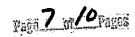
National Space Policy

Basic Principles

- Exploration and use of outer space for peaceful purposes by all nations. (C)
- Exploration and use of outer space for national well-being. (U)
- Rejection of any claims to sovereignty over outer space and no limitation on right to acquire data from space. (U)
- No limitation on operation of space systems in space. (U)
- U.S. will use space activities in support self-defense. (U)
- U.S. will maintain a national intelligence space program. (C)
- U.S. will pursue space activities to increase scientific knowledge, develop civil applications, and maintain leadership in space. (U)
- U.S. will conduct international cooperative space activities. (U)
- U.S. will develop and operate global active and passive remote sensing operations. (C)
- U.S. will maintain current responsibility and management relationships among sectors focused on civil, defense, and national intelligence objectives. (C)
- Close coordination, cooperation and information exchange will be maintained among sectors to avoid duplication and allow maximum cross-utilization. (U)







Character to delegate an account to the state of the stat



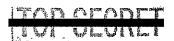



PRESIDENTIAL DIRECTIVE/NSC-37

National Space Policy

SECURITY

- The Fact of Satellite Reconnaissance is CONFIDENTIAL. (C)
- Special product controls will be used sparingly. (S)
- Strict control over public statements and background concerning space reconnaissance. (C)
- Changes to space intelligence security policy only by President. (C)







INFOSSITE 10 CLIENNEE

TOTAL LINE OFFICEN DESCRIPTIONS

TOTAL LINE OFFICENCE

TOTAL LINE







PRESIDENTIAL DIRECTIVE/NSC-37

National Space Policy

CIVIL EXPLOITATION

Space products and technology shall be made available to civil agencies within appropriate security constraints. The Intelligence Community may provide radio frequency mapping and surveys for the civil community under appropriate security controls.

U.S. shall conduct civil space programs

- U.S. shall encourage domestic commercial exploitation of space capabilities and systems. (U)
- Civil systems at or better than 10 meters resolution will be permitted under controls when justified. (C)
- Expanded civil use of intelligence space data and technology within appropriate security constraints is encouraged. (C)
- Data and results from civil programs will be provided the widest practical dissemination except for specific exceptions (Legislative, E.O. or directive). (U)

Civil	systems	may	be	equipped	bу	DOD	for	use	in
nation	nal emer	genci	.es	. (C)					


• U.S. will develop, manage and operate the Shuttle-based Space Transportation System through NASA in cooperation with DOD to service all authorized space users - domestic and foreign, commercial and governmental. (C)

TOP OF OTHER

Page 9 or 10 Pages

THE CHARM CHARM CHARMACHE STATE THE CHARMACHE OF CHARMACHE STATE THE CHARMACHE STATE OF C

(b)(1) (b)(3)





THE THE PROPERTY OF THE PROPER





PRESIDENTIAL DIRECTIVE/NSC-37

National Space Policy

Space Policy Coordination


- The NSC Policy Review Committee shall meet when appropriate to provide a forum to all federal agencies for their policy views; to review and advise on proposed changes to national space policy; to resolve issues referred to the Committee; and to provide for orderly and rapid referral of open issues to the President for decision as necessary. The PRC will meet at the call of the Chairman for these purposes, and when so convened, will be chaired by the Director, Office of Science and Technology Policy. (U)
- Interagency coordinating mechanisms will be employed to review and coordinate pertinent issues and projects, make evaluations, and implement policy decisions where appropriate. Special areas of interest include security and political risks involved with technology transfer and federal and private space operations involving remote sensing and communication. Unresolved policy issues will be forwarded to the PRC for review and resolution. (C)



IVI. VLV







HARREN VIEW

DECLASSIFIED



The state of the s

Declassified on Oct 14, 2022 following review by multiple agencies.

Report of Meeting

Civil Applications Committee

894054-28 CL 130

Held at the Special Mapping Center, USGS, Reston, Virginia 0930-1045 Hours, September 26, 1978

ATTENDANCE

Members, Alternates and Observers

William A. Radlinski, Chairman

Roy E. Fordham, Executive Secretary

Harold L. Strickland, Agriculture

John W. Jarman, Army - CE

Wilbur H. Eskite, Commerce

Albert C. Trakowski, EPA

Myron W. Krueger, NASA

Joseph A. Baclawski, COMIREX

Mark Macomber, DMA

Charles Murphy, NRO

Others

John M. DeNoyer, GS

William F. Lauersdorf, Interior

Edward M. Risley, Interior

Robert A. Smoak, Interior

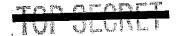
Malcolm J. Stephens, GS

Page / or Z Pages

MANDLE WA CONTROL SYSTEM ONLY

(b)(3)(b)(6)

..... Bilaniger san TENNY FISH OFFICE TENENTALY MELECUL OF CALCUMAT OFFER PICES White origin of (a) intertally organizate de CONTRACT IN STREET



13 - 894054-78

1. Approval of Agenda

67 1 11 1 3 675

The proposed agenda was approved with the addition of the following item.

- o Civil Space Policy
- Approval of Report of Meeting of June 20, 1978
 The report of the meeting on June 20 was approved as written.
- 3. General

The Chairman announced the designation of Dr. Robert A. Summers as the new DOE member of the Civil Applications Committee.

Dr. Summers succeeds Mr. Ted Albert who has accepted a position with the Geological Survey.

Charles Murphy announced that he will retire from Federal	
Government service, and introduced his replacement,	(b)(3 (b)(6
	,

(b)(3) (b)(6)

The Chairman invited the members of the CAC to participate in a briefing for Senator Adlai Stevenson, III on the classified activities being conducted in the E-1 facility. The briefing is scheduled for December 7, 1978, and is a follow-on to an earlier briefing presented by Mr. Fordham and Mr. Robinove (GS-EROS) for the Senator's Staff on the relationship between the Landsat program and the classified satellite program. Agencies that wish to participate should contact Mr. Fordham by November 24.


TOP STORE!

DECLASSIFIED

Page 2 of 7 Pages

HANDLE VIA





Release of Image Products

The Chairman announced that on August 25, the DCI had conveyed formal authorization for the Geological Survey to use TALENT-KEYHOLE imagery of U.S. areas to produce unclassified photomaps. Along with the authorization, the Chairman, COMIREX forwarded specific guidelines to the Geological Survey to be used for these applications. A summary of these guidelines is provided as enclosures 1 and 2.


Mr. Fordham presented a briefing on the role of image products (orthophotoquads) in the National Mapping Program. has produced approximately 22,000 orthophotoquads from unclassified photography, and has a program objective to produce 4,000 quads per year. The DCI's authorization will allow the GS to augment the unclassified program with products that are produced from the KH-9 imagery.

Dr. Baclawski indicated that a similar authorization was being prepared for the Department of Commerce to permit the use of classified satellite photography in the revision of their image products (harbor charts).

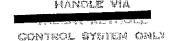
Use of Decompartmented Photography

The Chairman announced that the GS proposal to establish a secure facility in the Mid-Continent Mapping Center in Rolla, Missouri,

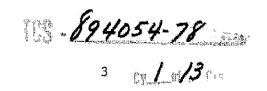
FIGURE CARD VISS



Para 3 of 7 Paras







has been approved by the DCI, and the guidelines for the implementation and operation of the facility have been received. Mr. Fordham briefed the committee members on the guidelines (see enclosure 3) and explained the operational parameters within which the classified source materials could be used in the GS facility at Rolla. A copy of the subject guidelines, "Use of Decompartmented KH-9 Photography for Map Production Purposes" (TCS 5248-78) is available for review in the E-1 building at Reston, Virginia,

6. Civil Space Policy

There was a general discussion about a draft memorandum for the President from the Chairman, Policy Review Committee (PRC) (Dr. Frank Press), subject: Civil Space Policy. The members of the CAC agreed that it would be inappropriate for the Committee to provide comments to the PRC in connection with this document.

7. Next Meeting


The next CAC meeting is scheduled for November 28, 1978, at 0930 hours, Special Mapping Center.

Enclosures 3

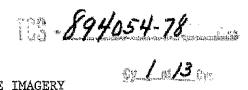
then general accitedamental springs of lightest speak their ENGELIEF IN PERSONAL ON



Page 4 of 7 Pages



The large and the second of th



UNCLASSIFIED USE OF SELECTED SATELLITE IMAGERY FOR

STANDARD-SERIES ORTHOPHOTOMAPS

Product:

Orthophotomaps of U.S. areas produced from

Panoramic or Strip photography

Classification: Unclassified

Source:

Imagery from KH-4, KH-5, KH-7, KH-8, and KH-9

camera systems

Provided:

Third generation or subsequent imagery with NIIRS 1-5 to be used as input.

Published product must not exceed NIIRS-3

- Input imagery must be rectified to eliminate characteristics that would attribute satellite source better than 5 feet in gound resolution.
- Reproduction format will conform to standard products. Scale of published product will not exceed 1:10,000
- Decompartmentation will be accomplished in a TK secure area.

Mensirifu. EXCEPT CAME PROPERTY SEED TWEETER ALERT LEVEL PROPERTY SERVICE DESCRIPTION OF THE PROPERTY OF TH went n arms

HANDLE VIA

CONTROL SYSTEM DAILY

Page 5 of 7 Pages

13-894-78

DECLASSIFIED

UNCLASSIFIED PHOTOMAPS OF ALASKA

Reinfland of a real laws had to a contribution find and the contribution

Product:

Image Map of Alaska produced from KH-9

Mapping Camera Subsystem

Classification:

Unclassified

Source:

Photography from KH-9 Mapping Camera Subsystem


Provided:

Reseau markings must be eliminated

Reproduction format will conform to standard product

Decompartmentation will be accomplished in a TK secure area.

COST PROTECTION STREET, TESTINGS. ALIMANETTI METERRETA IN ALIMANET PROPERTY PROPER THE WALL IN CLIEBTING "almostill the inte



DECLASSIFIED

Page 6 of 7 Pages

TOP OF ORIT

····



D. 1.013(y)

ROLLA USE OF DECOMPARTMENTED PHOTOGRAPHY

Subject:

Use of Decompartmented KH-9 Photography for

Map Production Purposes

Where:

Mid-Continent Mapping Center, USGS, Rolla, MO

Level of Security: SECRET - NO FOREIGN

Guidelines:

- Individuals who will work with SECRET-level materials must have had a full field investigation within past five years.
- Decompartmented materials will
 - --be minimum third generation contact or rectified continuous tone imagery with NIIRS 1-5.
 - --cover only areas specifically needed for mapping projects.
 - --not include any system markings.
 - --not be reproduced.
 - --be transmitted to Rolla via ARFCOS or other secure courier.
- Access will be restricted to U.S. Government individuals.
- Security of materials will be protected by a
 - --Personnel circulation control system (guard, cypher lock, etc.)
 - --Proper storage facilities under continuous Federal surveillance on a 24-hour basis or be appropriately alarmed with a quick response capability.

TENT THE STATES SECTION IN THE STATES OF STATES SECTION IN STATES OF STATES SECTION IN STATES OF STATES OF

TOP SCORE

HAMPLE VIZ

EMMINDE GYMFEN CHEY

DECLASSIFIED

Pere Z M Z Prem



Declassified on Oct 14, 2022 following review by multiple agencies. - 050296-79

Report of Meeting

Cy Lai 13 Cyc

Civil Applications Committee

Held at the Special Mapping Center, USGS-Reston, Virginia 0930-1215 Hours, October 25, 1979

2 1 NOV 1979

ATTENDANCE

Members, Alternates and Observers

Roy E. Fordham, Chairman

Harold L. Strickland, Agriculture

John W. Jarman, Army-CE

Wilbur H. Eskite, Commerce

Robert F. Holmes, EPA

William P. Raney, NASA

Joseph A. Baclawski, COMIREX



(b)(3) (b)(6)

Gerald Gibson, DOE

Shirley A. Sostman, DMA

Others

Robert E. Rosenthal, DOE

Larry W. Fritz, NOS

Frederick J. Doyle, GS

Ray P. Allison, FS

Donald D. Loff, FS

Richard H. Gilbert, SCS

Malcolm J. Stephens, GS

John A. Nordberg, GS

DERIVATIVE CLBY Fordham-USGS EMC L DECLKI NEVW ON 21 November 1999 DERIVED FROM CX-D-2,9/3

Page 1 of 3

CONTROL SYSTEM ONLY

DECLASSIFIED



050296-19

3 1 13 m

1. Approval of Agenda

The proposed agenda was approved as presented.

- Approval of Report of Meeting of September 26, 1978
 The report of the meeting on September 26 was approved as written.
- Approval of Requirements
 The requirement package for Mission 1216 was approved as briefed.
- 4. Review of Accomplishments

 Accomplishments of Mission 1215 were presented. The group commented on the apparent low accomplishment of the pan system--138,000 SNM for expenditure of 6,000 feet of film. However, these figures may change as not all of the imagery from Mission 1215 has been received and analyzed. The return for the frame camera was excellent--
- 5. Review of Policy Issues

598,000 SNM for 170 frames.

Dr. Baclawski reviewed the findings of the Policy Review Committee and Presidential Directives 37 and 42 concerning National Space Policy. The findings of the Task Force for Declassification were also discussed. Four volumes of studies have been released covering declassification, SALT monitoring, and release of information to the public in support of verification of compliance with SALT. With respect to the continuation of our allocation of film resource in

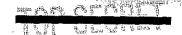
Page 2 of 3

DERIVATIVE CLEY Fordham-USGS EMC CIDECL & REVW ON 21 November 1999 DERIVED FROM CX-D-2.9/3



MANDLE VIA
COUTEOL SYSTEM ONLY

DECLASSIFIED



050296-19

		1	2 01 d & 67	§(b)(3)
	the current system,	stated that we cou	ıld expect	(b)(6)
	the current level for the next few	years.		
6.	The Use of Decompartmented Photogram	aphy		
	Mr. Roy Fordham reported on the us	e of decompartmente	ed material	
	in the Rolla, Missouri facility.		stated that	(b)(3) (b)(6)
	provisions for use of decompartmen	ted imagery have be	en solidly	
	established and this type of use i	s to be encouraged	in lieu of	
	declassification.			

- 7. Utilization of Large Format Camera
 - Mr. Fred Doyle provided a briefing on the Large Format Camera. The first camera is scheduled to be flown on Space Shuttle (STS) Mission 9 in 1981, or on Mission 23 in 1983. Because of Space Shuttle delays it has been suggested that the camera be used initially in conventional aircraft. However, this would require additional funding for modifying the aircraft and also for requalifying the camera for space. A discussion followed concerning the pros, cons, and relative costs of space versus conventional photography.
- The next meeting will be scheduled for the Spring of 1980.

DERIVATIVE CLEY Fordham-USGS EMC CIDECLE REVW ON 21 November 1999 WVED FROM CX-D-2.9/3

Page 3 of 3

HANDLE VIA

CONTROL SYSTEM ONLY